

WORKING WEEK 2021 20-25 JUNE

Kelly HENDERSON and John R. PORTER

Paper ID-11009

Joining the Dots: Analysis of the Trigonometrical Survey of the Adelaide Plains 1837-1838

Wednesday 23 June 2021, 15.00-16.30 (CEST)




















John R. Porter

18th Surveyor General of South Australia, served as South Australia's Division President and Federal Councillor; while stationed overseas represented Australia in FIG Commission 1. 2007 Light's Survey of Adelaide – facts, fables and fancies South Australian Geographical Journal, Vol 106, pp 53-83. (Royal Geographical Society of South Australia Inc., Adelaide)

2010 South Australia's Shining Light (FIG Sydney Congress 2010)

www.fig.net/pub/fig2010/papers/hws03/hws03 porter 4719.pdf

Commencement of Trig Monumentation Project, arising from FIG IIHS&M Honorary Director Jan De Graeve's visit to South Australia regarding the potential world heritage values of William Light's plan and survey of the Town, Port and District of Adelaide.

Publication pending (in editing):

South Australia's Cadastral Surveyors, 1836-1986

- Biographical dictionary of SA Land Surveyors, over 1000 entries

















Monumentation of TRIG STATION A

Placement of plaque marking the District of Adelaide Trigonometrical Survey Master Station, corner of North and West Terraces, on the anniversary of William Light's birth, 27 April 2018.

From R-L: The Lady Mayoress of Adelaide Mrs Genevieve Theseira-Haese; Mr Michael Burdett, Surveyor-General of South Australia; Dr Walter Dollman National Trust of South Australia Councillor and Adelaide Branch Chairman; Dr John Ward, Principal of Sundials Australia (monument supplier), The Lord Mayor of Adelaide Martin Haese, and Adelaide City Area Deputy Lord Mayor and Councillor Sandy Wilkinson, who secured Council funding and support.

Unveiling of design on the 180th anniversary, 2 May 2017: Louise Friis-Hansen, FIG Director, Adelaide commemoration of the first trigonometric allotment in coordinated system www.fig.net/news/news_2017/05_adelaide.asp














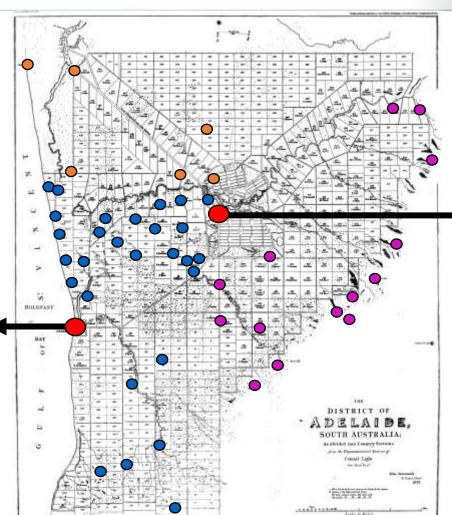


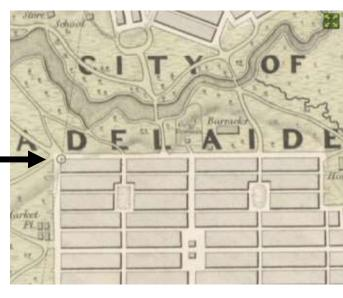




Holdfast Bay FLAGSTAFF TRIG STATION







TRIG STATION A **Master Station**







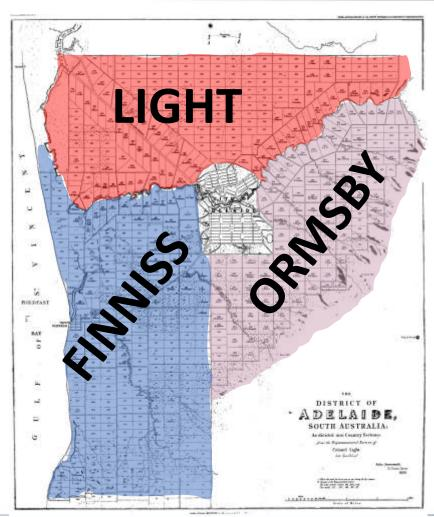












Adelaide Plain divided into 3 field survey parties

North of the River Torrens

From Mount Lofty Ranges foothills to coast – supervised by Light

South of the River Torrens

East of Goodwood Road line to Mount Lofty Ranges foothills – supervised by Ormsby

West of the baseline to the coast – supervised by Finniss

















All three sectors were surveyed in the same manner and properly interconnected.

This enabled topographical data collected by all survey parties to be integrated and plotted to form the base plan for the design of the original layout of the rural Sections and road alignments of Light's 'Plan of the Preliminary Country Sections in the District of Adelaide, South Australia' c. May 1838.

Image reproduced by courtesy of The National Archives, London, England, CO700/SOUTH AUSTRALIA-2Pt1 (4). The Public Record Office gives no warranty as to the accuracy, completeness or fitness for the purposes of the information provided. Images may be used only for purposes of

research, private study or education. Applications for any other use should be made to the TNA Image Library, Kew, Richmond, Surrey TW9 4DU.

Infringement of the above condition may result in legal action.







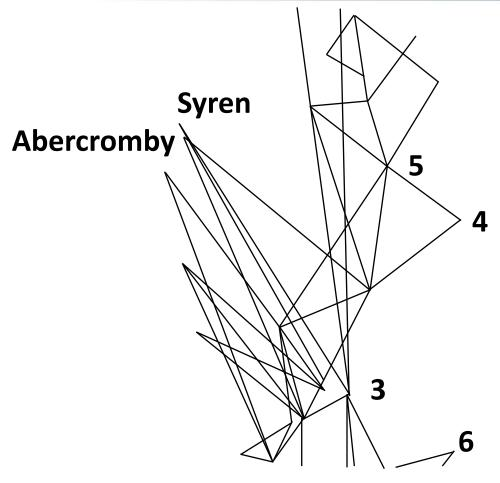















Detail: Light's Port River Trig survey network, circa Nov 1837. State Library of SA PRG1/6/262 [Light Collection].







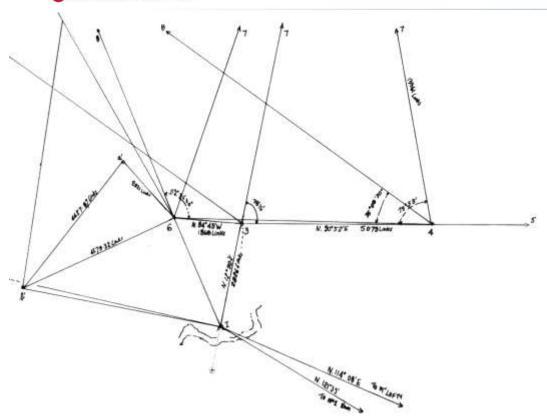


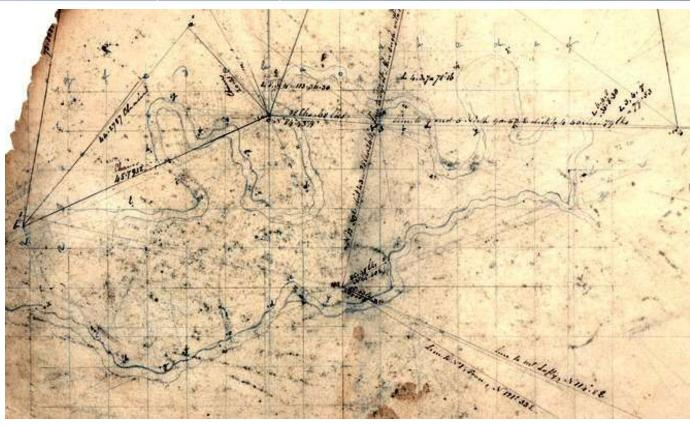












Above Left: Diagram detail of Light's Traverse and trigonometric network along former river course, north of the River Torrens, bearings to Mt Lofty, N 114° 08′ E, and No.1 Town [Station A] N 121° 33′ [E].

Drawn by J.R. Porter, from State Library of South Australia PRG1/6/261 [Light Collection] (above right).




















Angles from **Station D** end of base

Base **A** 360° Mt Lofty..... 32°17′

Flag **B** 355° [0]1′ - 355 [0]0

Flagstaff at Holdfast Bay 131° [0]3′- 131 [0]2′

She Oak on Coast to stem 166° 35'

Red & Blue on Coast. O F 201° 08' O E Hardy's Flag 25° 07'

Angles from O B.

End of Base A 360° O C 256° 45'

Mt Lofty $33^{\circ} 54' - 33^{\circ} 47'$ Base **D** $171^{\circ} 38'$

End of wood east side of line **BA** 56° 07′ Wood N.E. of **AB** 12° 34′

E. Hardy's Flag 66° 34′

Saturday 6th [MAY 1837] went to Holdfast Bay took angles from the **flagstaff**. Cannan and Stone went to sea coast to put up **Station F.** two red stripes, blue between.

SA DEPARTMENT OF LANDS FIELD BOOK No. 76
Journal of BT FINNISS Survey of Adelaide 1837-38, Bases & Angles

















DATE	TRIG STATION	LOCATION	DESCRIPTION
Late 1836	Flagstaff, Holdfast Bay	Coast sandhill, south of Patawalonga	Established by Light
January 1837	Α	NW corner of Town Acre 1	Starting Point of Town Survey
2 May	A	Country Survey starts from Trig A	Finniss with 4 men: Symonds, Hardy, Finch and Wellman
	В	Country Section 92	By Cannan & Stone
	E (Hardy's Flag)	Country Section 50, on plain	
3 May 1837	D	Country Section 164	Finniss with Cannan & Stone
	A, B and D; Base A-D	Angles taken	
4 May	AD Base line	Base line flagged out; measured 2 miles	Finniss, Cannan, Hardy, Symonds, Finch & Stone
14-15 May	Base AD remeasured and second re-measure		
17 May	Base BE measurement; measured across Base AD		









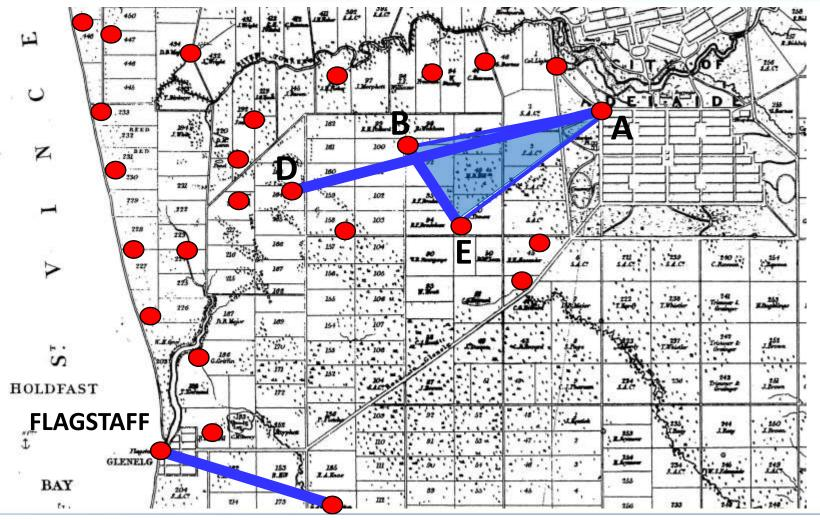


PLATINUM SPONSORS









BASELINES

A - D

B - E

Flagstaff – 2







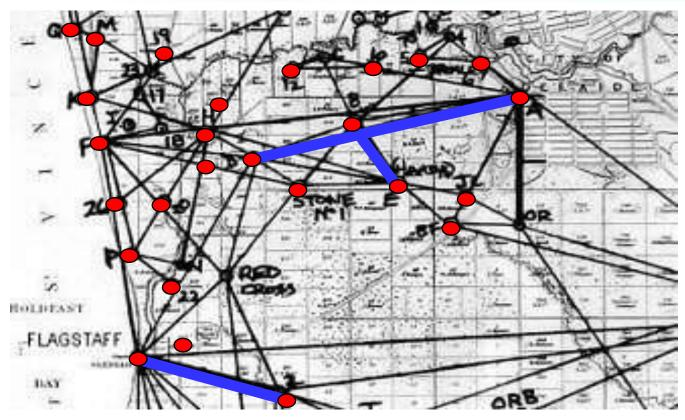


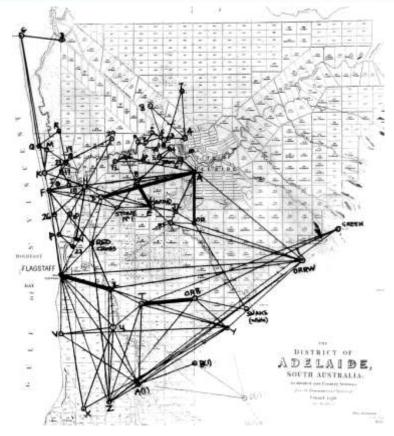












Rough working diagram of original District of Adelaide Trig Stations' names and approximate localities, identified by J.R. Porter and K. Henderson as at end of March 2021.





















Detail of Art Gallery of South Australia Accession 0.668

William Light (1786 – 1839)
First Surveyor General
of South Australia

"... ships can pick off their positions on the globe, and shape their course from one part of the world to the other with great accuracy ... and so could we give over the country sections ... "



Light, Colonel William (Australia, 1786-1839); oil painting Courtesy of the Art Gallery of South Australia, Adelaide







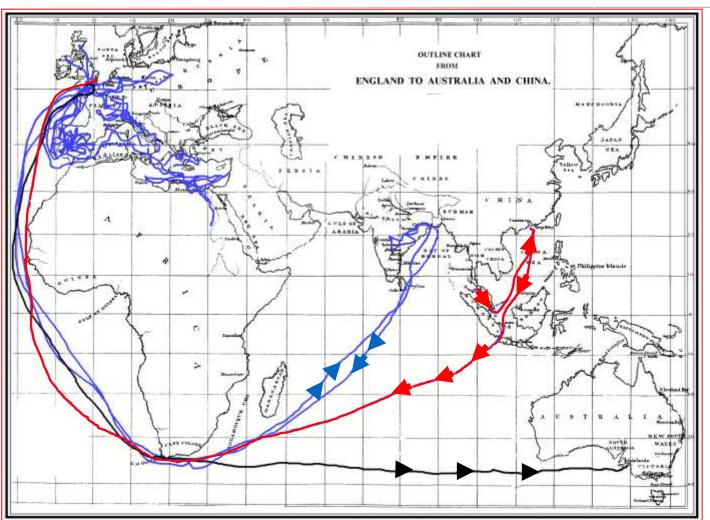














1792-3 (aged 6 yrs) From Penang, via Canton, to England



c.1805
From England to
India, and return;
later service in
Peninsular War and
Egyptian Navy



1836 From London to South Australia (Surveyor General)









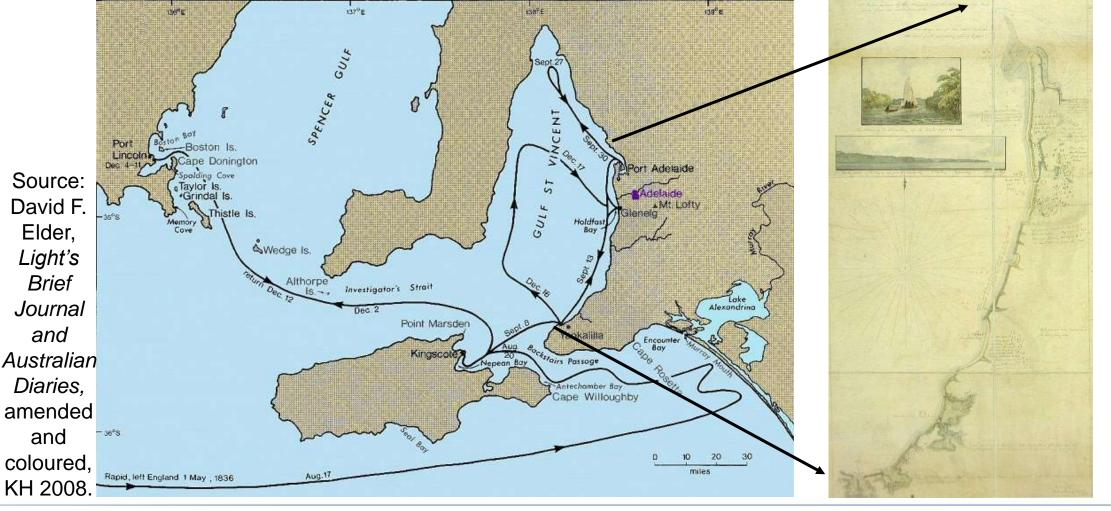








Source: David F. Elder, Light's Brief Journal and Australian Diaries, amended and coloured,



East Coast of Gulf St Vincent

Nov 1836





















State of the art survey equipment, despite transport by sailing vessel, on foot, with hand carts, and bullock wagons



















Integrated Land and Water Management

Evaluation of flood risk, carefully positioning the city on rising ground, deliberately avoiding areas liable to inundation and west of the Mt Lofty Ranges where there was less likehood of being drought-affected

WATER

- Commodious all-seasons mercantile harbour, safe shipping routes and anchorages
- Evaluation of fresh water sources for current & future population
- Coastal and riverbank reserves

LAND

- Best site for an agrarian settlement and a healthy capital / seat of government, adjacent fertile land
- Open space: squares, gardens and public walks
- Transport network

















Primary advantages sought for the first town:

- 1. A commodious harbour, safe and accessible at all seasons of the year
- 2. A considerable tract of fertile land immediately adjoining
- 3. An abundant supply of water
- 4. Facilities for internal communication
- 5. Facilities for communication with other ports
- 6. Distance from the limits of the colony, as a means of avoiding interference from without in the principle of colonization
- 7. The neighbourhood of extensive sheepwalks

Secondary advantages:

- 8. A supply of building materials, as timber, stone, or brick, earth and lime
- 9. Facilities for drainage
- 10. Coal.

















South Australian Commissioners' instructions to Colonel William Light, March 1836

"You will now proceed to make a careful examination of the coast in the central parts of the colony..."

"Having completed the surveys here indicated ... you will proceed to determine which of the several sites shall be selected as that of the first town; a duty which you are hereby fully authorized and required to discharge ... a duty which the prosperity of the colony so greatly depends."

7: The lands comprised within the site of the first town will be divided into 1,000 sections of an acre each...

- 17. "When you have determined the site of the first town ... you will make the necessary reserves for squares, public walks and quays."
- 18. "You will next proceed to survey, lay out and map the surrounding district...with a reserved road adjoining each section..."
- 19. "In all your surveys you will reserve as a public road all land on the coast within not less than 100 feet of the highwater mark, and you will also reserve a road, at least 66 feet wide, along each side of every navigable river..."



















Art Gallery of South Australia

"...a man that cannot establish a meridian line, that is not capable of finding his latitude or longitude, that cannot determine the variation of the compass or conduct a survey trigonometrically – to be Surveyor-General in a new country is truly laughable ... "

"...Parallels of latitude and meridians of longitude are imaginary lines, but ships can pick off their positions on the globe, and shape their course from one part of the world to the other with great accuracy by them, and so could we give over the country sections ..."

William Light to Edward Gibbon Wakefield, Adelaide, July 22, 1838 [Source: M. P. Mayo, *The Life and Letters of Col. William Light*, Adelaide, 1937, pp.244-246]



















Art Gallery of South Australia

The geographical position of the present site cannot be disputed ...

Brief Journal, Light, 1837

My previous observations at sea ... before I saw this country, were that all the vapours from the prevalent southwesterly winds would rest on the mountains here, and that we should *if we could locate this side of the* gulf, be never in dread of those droughts so often experienced on the eastern coast of Australia. (Oct 1836)

Brief Journal, Light, 1836



















Art Gallery of South Australia

"... the obstructions for this work were greater on this particular spot than any other part of the plain."

'Why choose it?' I answer, 'Because it was on a beautiful and gently rising ground, and formed altogether a better connection with the river than any other place.'

30 Dec 1836: 'On examining ... some distance up and down the river, I saw evident marks of the river overflowing its banks, and this made me resolve upon the first site I had chosen ... the most beautiful position for a town in the country...'

3-11 Jan 1837: 'I was employed in looking repeatedly over the ground, and devising in my own mind the best method of laying out the town according to the course of the river, and the nature of the ground...'















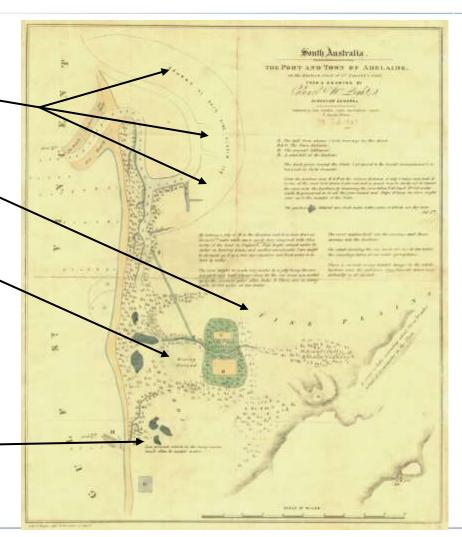


All within this Line is swampy

Fine Plains

Rising Ground

Low grounds which in the rainy season must often be under water



South Australia

The Port and Town of Adelaide on the Eastern Coast of St. Vincent's Gulf

From a Drawing by Colonel W. Light Surveyor General

State Library of South Australia www.collections.sa.gov.au/resource/C+195/2

















Light (and his team) "... had no common work to achieve;

- ... had to perform it under no common circumstances;
- ... had done it in no common manner.

With limited means, in a limited time, against all the opposition which a jealousy of trust so properly confided to him would provoke in one and all, that bigoted ignorance or personal interest could contrive in others, amidst slanders here, and in spite of complaint sent to England, he has gone steadily on – has give us a spot and a plan for a capital of which we may justly be proud ...

Light and his survey team had succeeded in building the foundational spatial infrastructure that gave South Australia a chance to have a future.














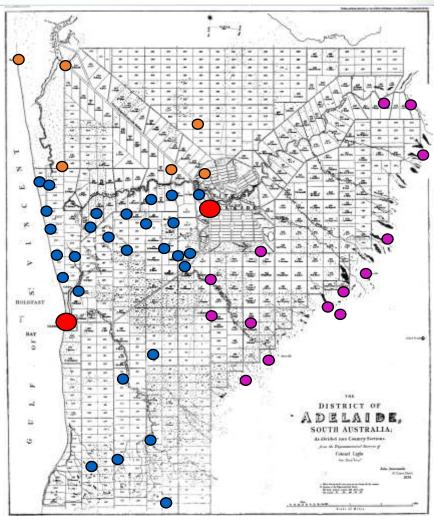







Holdfast Bay FLAGSTAFF TRIG STATION







Light's Monument Light Square, ADELAIDE











