Cadastral mapping of water as an individualised human right: Water, water everywhere, nor any drop to drink

Leslie Downie

BA LLB HONS (English) MPhil(Geomatics)





I am so sorry I am unable to present this personally, due to COVID constraints. Please note the concepts in this paper can also be applied to distribution of essential goods for the use of households in need during the pandemic.

#### FIG Working Week 2020 - Amsterdam

Powerpoint and images may not be used for any purpose other than L Downie's FIG Working Week 2020 presentation, due to copyright terms

#### Every human has the right to shelter (housing), food and water

Title deeds record an owner as an individual right holder This makes landowners' rights stronger than their dependents' rights

Individualised title deeds leave others in the household group at risk



Image L Downie ©

Records for potable water in the name of one person will run the same risk

### The South African cadastre is now at a WATERshed

 Private ownership by individualised deeds and surveyors' diagrams have been registered in the Cape cadastre over five centuries, with South African land titling implemented by the Dutch in late 1600's

(Titling system retained by British colonisers)

- \* A deed of transfer (*transportakte*) is still the 'vessel' that transfers land
- \* Deeds for land are registered in the names of individuals or co-owners
- \* <u>Rights of poor dependents that are not</u> recorded in the cadastre are easily lost
- \* Pro-poor water rights in SA use a similar individualised 'vessel' to record water in the name of an accountholder

#### Is it time to get out of the boat?




(British seascape and landscape artist) Late 1600's

Powerpoint and images may not be used for any purpose other than L Downie's FIG Working Week 2020 powerpoint presentation, due to copyright terms

The Western Cape in South Africa recently had a serious drought. A 'day zero' was imminent, in which municipal potable water could no longer be supplied. This paper looks at the scenario of citizens needing to queue for water. The issues are similar to those for queuing for essential goods during COVID lockdowns.

### DAY ZERO - the day taps run dry



### The South African cadastre is now at a WATERshed

A cadastre / land information system (LIS) records en*title*ments Water records will be included in our integrated and consolidated system

SA is working towards one data portal for all land administration and information records



Will 21st Century imperialistic wars / group conflicts be fought over water before land?

Records for potable water should be seen as a critical *titling* challenge

#### CADASTRAL TITLING: Does the West know how to go about it?

The African communitarian worldview often conflicts with the Western notion of individual rights. Individualised title deeds (and being able to sell land) is problematic in customary societies.





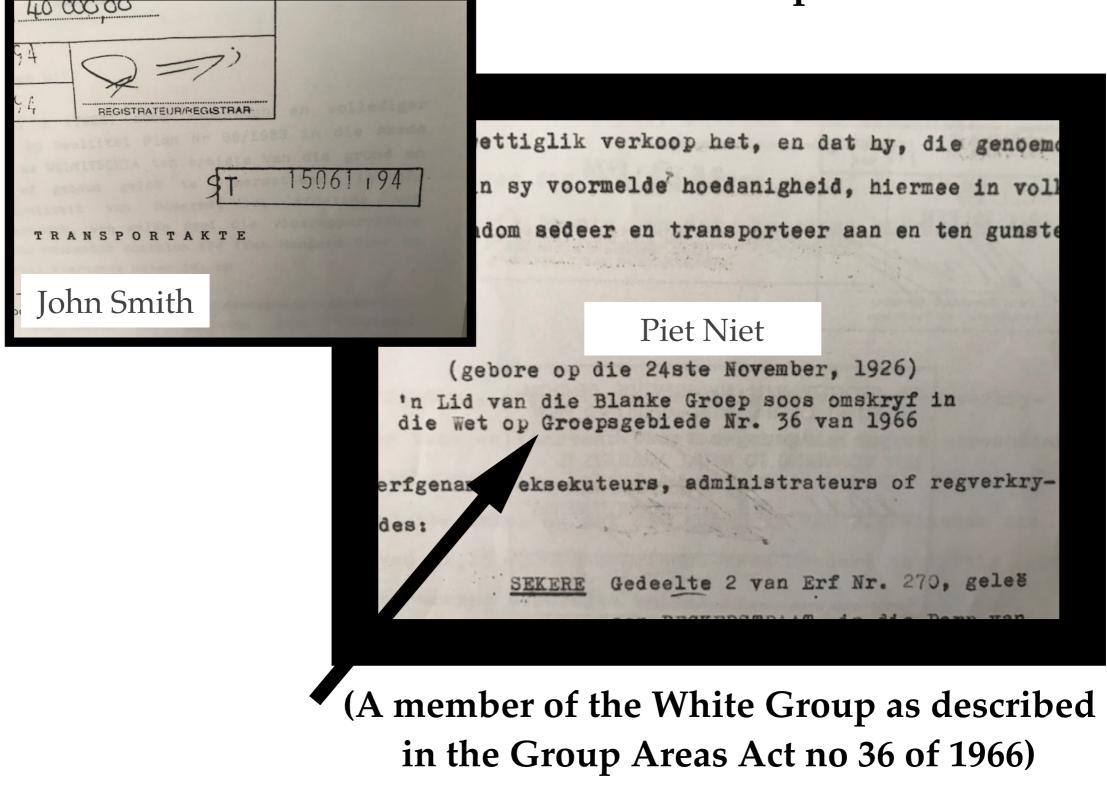
Image L Downie ©

Constitutional equality principles founded on Western philosophical principles often conflict with group and traditional rights

Will 21st Century land and water information systems achieve a better balance between communitarian rights and individualised rights?

Copyright L Downie 2020. Slide and image not for reproduction.

# Centuries of rights that have been lost were facilitated by colonial and apartheid cadastre



Copyright L Downie 2020. Slide and image not for reproduction.

#### Centuries of women's rights lost with patriarchal cadastral practices

Eg: Wives' names often left out of older land records —> rights made invisible



#### 'Consummation Close'

*'Consummation Close'* L Downie © Rodin image courtesy of the Rupert Museum

The legal and surveying professions are The gatekeepers of formal land records and how they should be structured

Every LIS practitioner should read: *Invisible Women: Exposing data bias in a world designed for men* Caroline C Perez 2019

> Who is responsible? 'We men' / 'Wo-men'

Copyright L Downie 2020. Slide and images not for reproduction.

#### Every human has the right to shelter (housing), food and water

Title deeds record an owner as an individual right holder This makes landowners' rights stronger than their dependents' rights

Individualised title deeds (in the name of an owner or co-owners) often leave the rights of other vulnerable dependents in the household at risk



Image L Downie ©


Records for free potable water intended for a an indigent household (but recorded in the name of one person) will run the same risk


### Designing an LIS for water: Focus on the law as a process

#### SA gives indigent households 6 Kl of free water monthly

		APPLIC	CATION FOR INDIGENT/SUBSIDY	
Note:				
1.	This applica	plication is to be completed by the person responsible for the payment of the account.		
2.	Copies of the following documents must accompany the application for the payment of the account.			
3.	In order for the application to be considered, the applicant may not have more than one proper			
Name of Account Holder / Applicant Date of Application : Owner (Please tick with X) (Please Residential Address :		Tenant (Please tick with X)	Number of properties registered in applicants name:	
Area:				
Erf Num	ber:			
		Husband	Wife	
Sumame	9:			
First Nar	nes:		<u> </u>	
ID Numb	er:			
Telephor	20			

LIS practitioners must use their common sense. Watch how the process of recording the 'right holder' affects other's rights.

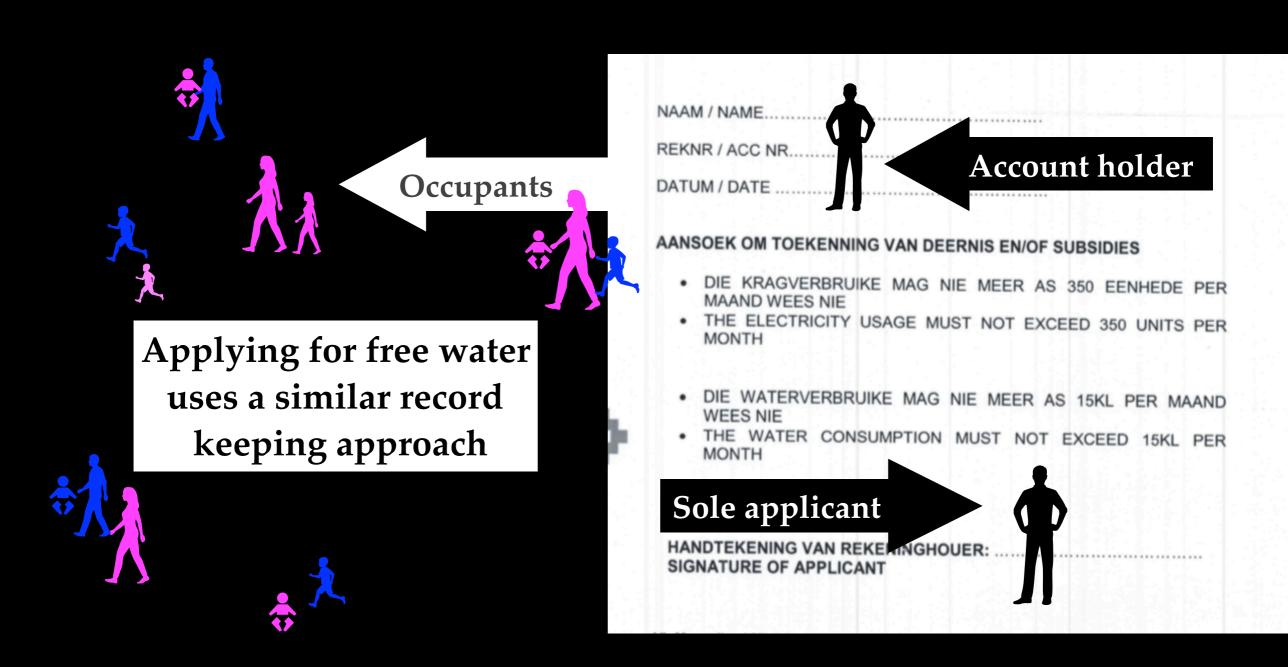




When you fill in a government form look how sole right holders are created. Watch how the information about dependents 'walks of' the official page.

### Account holder = the formal holder of the free water right

1 in 3 parcels of privately owned land registered in the SA cadastre was previously state-subsidised. Most awarded for free to households in need. BUT individualised land titling left household dependents invisible.



### Information about individual dependents <u>must</u> be recorded If not, dependents' human right to water will remain an *illusion*



*'The Seducer'* by Rene Magritte

Image of the painting *'The Seducer'* not inserted, for copyright reasons.



#### Correct cadastral mapping of indigent dependents could offer a real-world solution for resolving many water conflicts

'The Seducer' Rene Magritte Gallery © Slide may not be used for any purpose other than L Downie's FIG Working Week 2020 powerpoint presentation.

# **THANK YOU**

## Leslie Downie

BA LLB HONS (English) MPhil (Geomatics) LIS tenure law specialist, attorney, notary, conveyancer, mediator

Michalsons Lexing Inc Cape Town Privacy, data protection, access to informaton, IT, ICT, cybercrime, robot law Enabling lawful digital transformation www.michalsons.com

