

Helsinki Finland 29 May - 2 June 2017

Guy Mercier, Francis Roy, Étienne Berthold, Yaïves Ferland

Understanding current cities through the individual actions of land developers:

A new biographical methodology

UNIVERSITÉ

Université Laval, Québec (Canada)

Surveying the world of tomorrow - From digitalisation to augmented reality




















Surveying the world of tomorrow -

Helsinki Finland 29 May - 2 June 2017

From digitalisation to augmented reality

QUESTION

- How future urban development vision is transformed into reality?
 - What is the role of local authorities in realising that vision?
 - What is the contribution of private land developers for implementing that vision and for seizing trends?

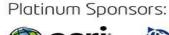



















Surveying the world of tomorrow -

Helsinki Finland 29 May - 2 June 2017

From digitalisation to augmented reality

INTRODUCTION TO URBAN DEVELOPMENT

- City-planning instrument, which defines the public spatial vision and general trends of a community's future.
 - Urban development is not just about making a plan!
- A theoretical and idealized image of the city in the making:
 - Instrumented with very precise technical standards and rules.
 - Zoning for dividing the local territory into geographical zones and assigning them to specific and exclusive functions.
























Surveying the world of tomorrow -

Helsinki Finland 29 May - 2 June 2017

From digitalisation to augmented reality

INTRODUCTION TO LAND DEVELOPERS

- From an industrial who develop land to lodge his working force (employees) ...
 - Garden-City
 - Utopia
 - Maintenance of the working force
- ... to professional land developers
 - Specialization
 - Ad hoc teams


















Surveying the world of tomorrow -

Helsinki Finland 29 May - 2 June 2017

From digitalisation to augmented reality

URBAN DEVELOPMENT VISION

- Public Stand-Point = Master Plan and Zoning
 - Guidelines and Orientations



- Future Needs
- Competition and rivalry
- Specific alliances
- Capital mobilization
























Surveying the world of tomorrow -

Helsinki Finland 29 May - 2 June 2017

From digitalisation to augmented reality

SCIENTIFIC CHALLENGE

- Understanding urban development though individual land developers
 - Their visions
 - Figure out the urban trends before anyone else
 - Their actions
 - Define the needs / Seize the opportunities
 - Their projects
 - Set up development operations / Build / Sell


















Surveying the world of tomorrow -

Helsinki Finland 29 May - 2 June 2017

From digitalisation to augmented reality

CASE OF QUEBEC CITY

- Context of Post-World War II Urban Development
 - Conservation of a Patrimonial (Heritage) City
 - Modernisation of a Capital City
- Modern Public Administration
 - Jobs for Young Professionals
 - New residential requirements
 - Commercial structure: Mall, ...
- Connected City























Surveying the world of tomorrow -

Helsinki Finland 29 May - 2 June 2017

From digitalisation to augmented reality

THE MAKING-OF A LAND DEVELOPER

- Marcel Adams
 - Biography based on its land development operations
 - Methodology: analysis of his land and real estate transactions and operations
 - Main sources: Land Registry, Cadastre
 - Understanding the global (entire) work
 (and not only each land development operation)






















Surveying the world of tomorrow -

Helsinki Finland 29 May - 2 June 2017

From digitalisation to augmented reality

NETWORKING

- A land developer's success relies on networking.
 - Can't be an independent self-made-man.
- Network:
 - Municipal authorities
 - Major Land Owners (like Religious Communities)
 - Commercial Anchors (Banks, Supermarkets, Cinemas, Retailers, ...)
 - Creditors


















Surveying the world of tomorrow -

Helsinki Finland 29 May - 2 June 2017

From digitalisation to augmented reality

HOUSING FOR YOUNG PROFESSIONALS

- 1960 = Creation of a Modern Public Administration
 - New Jobs for Young Professionals
 - Housing
 - Commerce
 - Mobility




















Surveying the world of tomorrow -

Helsinki Finland 29 May - 2 June 2017

From digitalisation to augmented reality

NEW OPPORTUNITY





















Surveying the world of tomorrow -

Helsinki Finland 29 May - 2 June 2017

From digitalisation to augmented reality

NEW OPPORTUNITY

1963-1965






















Surveying the world of tomorrow -

Helsinki Finland 29 May - 2 June 2017

BIG BUSINESS RECORDED AS NEW SUPERMARKET IS OPENED

From digitalisation to augmented reality

COMMERCIAL FUNCTION

- Private Arrangements
 - Contractual Obligations for certain types of development
 - A Supermarket

 (to serve a newly-constructed residential area)

For 1 \$

entre le Blwd. Ste Aune et le Chemin de la Canardère devra servir exclusivement pour y ériger et maintenir un centre commercial ou centre d'achat, c'est-2a-dire pour l'établissement de maggains et conducres de détuil.

La partie restante da terrain, c'est-à-dire celle située au sud du Blvd. Ste Anne devra servir exclusivement pour des fins commerciales ou industrielles, c'est-à-dire à l'exclusion de toutes fins résidentielles, avos interdiction cependant d'y Stablir des commerces, industries, annufactures et autres Stablissements qui pourraient Stre considérés muisibles par la partie de première part tels que abattoir, tannerie, savonnerie, manufacture de colle, de goudren ou autres que la partie de première part pourrait à su seule discrétion considérer muisibles ou indésirables.




















Surveying the world of tomorrow -

Helsinki Finland 29 May - 2 June 2017

From digitalisation to augmented reality

A MALL IN THE MIDDLE OF NOWHERE

1963-1965



















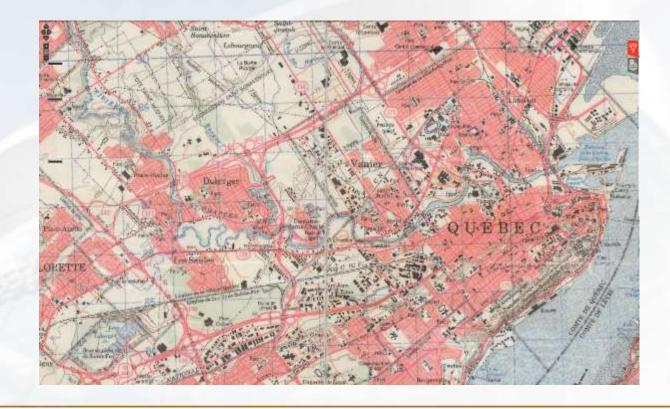


Surveying the world of tomorrow -

Helsinki Finland 29 May - 2 June 2017

From digitalisation to augmented reality

A MALL IN THE MIDDLE OF NOWHERE




















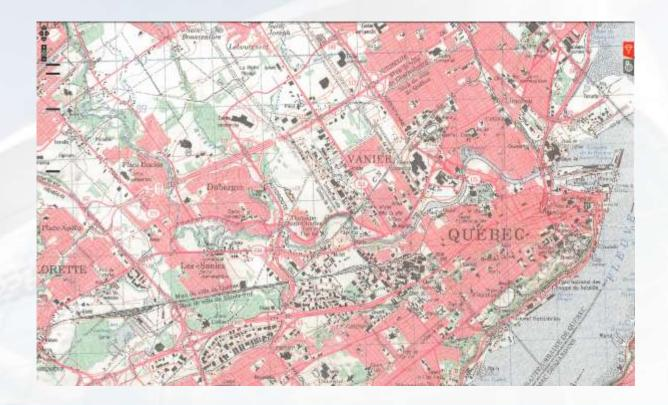


Surveying the world of tomorrow -

Helsinki Finland 29 May - 2 June 2017

From digitalisation to augmented reality

A MALL IN THE MIDDLE OF NOWHERE






















Surveying the world of tomorrow -

Helsinki Finland 29 May - 2 June 2017

From digitalisation to augmented reality

A NEW URBAN DEVELOPMENT CORE






















Surveying the world of tomorrow -

Helsinki Finland 29 May - 2 June 2017

From digitalisation to augmented reality

A NEW URBAN DEVELOPMENT CORE

- Agricultural Land Reserve (or Bank)
 - Acquisition over a 10 year-period
- Opportunity = Highway Construction
 - Exit leading directly to the parking lot
- Construction of a Mall out of nowhere
 - Vision of development
- Nowadays = Major Development Core of the Quebec City Metropolitan Area






















Surveying the world of tomorrow -

Helsinki Finland 29 May - 2 June 2017

From digitalisation to augmented reality

CONCLUSION

- Structuration of a New Methodology
 - Research, documentation and analysis of legal documents related to land transactions
 - Land
 - Private companies
 - Land Register, Cadastre
 - Biography based on land transactions and operations















