# 

## Marine Information Systems: Reality and Visions of Augmented Reality

Michael SUTHERLAND and Charisse GRIFFITH-CHARLES, Trinidad and Tobago

> Surveying the world of tomorrow -From digitalisation to augmented reality







Surveying the world of tomorrow -

Helsinki Finland 29 May - 2 June 2017

From digitalisation to augmented reality

### **THE PRESENTATION**

- The importance of oceans
- Oceans: Multiple and overlapping interests
- Oceans: Multiple overlapping frameworks
- Marine/Maritime information systems
- Augmented reality
- Augmented reality ~ Oceans





Surveying the world of tomorrow – Hel

Helsinki Finland 29 May - 2 June 2017

From digitalisation to augmented reality

## THE IMPORTANCE OF OCEANS

- \$€£¥Billions contributed to GDP
- National defence
- Transportation of consumer goods
- Fisheries and aquaculture
- Ocean mineral extraction
- Tourism
- Recreation
- Bio-prospecting
- Non-renewable and renewable energy...



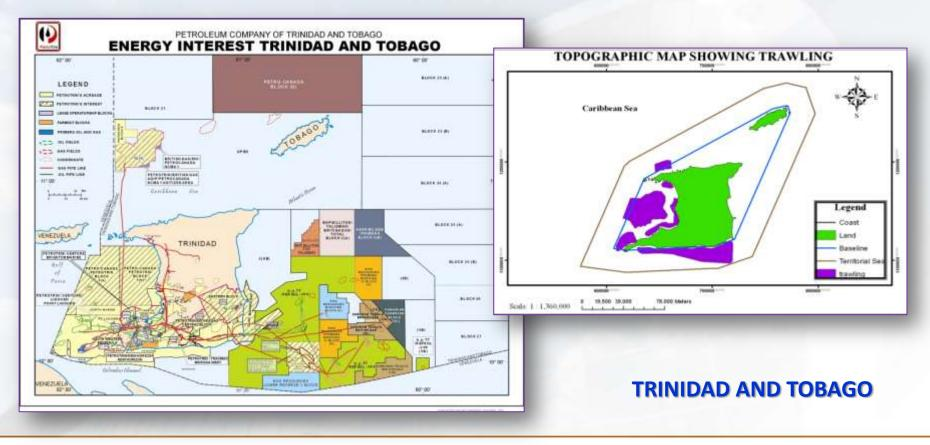




Surveying the world of tomorrow - Helsinki Finland 29 May - 2 June 2017

From digitalisation to augmented reality

#### **OCEANS:** MULTIPLE USERS OVERLAPPING INTERESTS





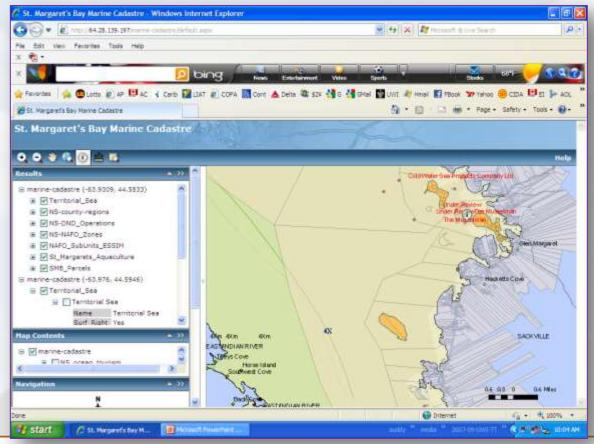


Surveying the world of tomorrow -

Helsinki Finland 29 May - 2 June 2017

From digitalisation to augmented reality

#### **OCEANS:** MULTIPLE USERS OVERLAPPING INTERESTS



#### **NOVA SCOTIA, CANADA**





Surveying the world of tomorrow –

Helsinki Finland 29 May - 2 June 2017

From digitalisation to augmented reality

#### **OCEANS:** MULTIPLE GOVERNANCE FRAMEWORKS

- Ocean governance
- Law of the Sea
- Marine Spatial Planning ...









Surveying the world of tomorrow –

Helsinki Finland 29 May - 2 June 2017

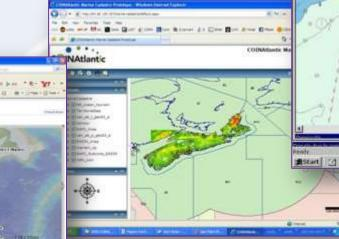
From digitalisation to augmented reality

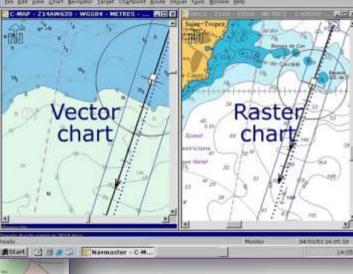
## **MARINE/MARITIME INFORMATION SYSTEMS**

- Navigation Charts (Paper/ENC)
- Marine Cadastre

W . . .

• MGDI...





- What is there?
- Where are we in relation to what is there?





Surveying the world of tomorrow - Helsinki Finland 29 May - 2 June 2017

From digitalisation to augmented reality

#### **AUGMENTED REALITY**

Augmented reality is the integration of digital information with the user's environment in real time. Unlike virtual reality, which creates a totally artificial environment, augmented reality uses the existing environment and overlays new information on top of it.

A live direct or indirect view of a physical, real-world environment whose elements are augmented (or supplemented) by computer-generated sensory input such as sound, video, graphics or GPS data.

https://en.wikipedia.org/wiki/Augmented\_reality





Surveying the world of tomorrow -

Helsinki Finland 29 May - 2 June 2017

From digitalisation to augmented reality

#### **AUGMENTED REALITY**







Surveying the world of tomorrow -

Helsinki Finland 29 May – 2 June 2017

From digitalisation to augmented reality

#### **AUGMENTED REALITY**



http://www.augmentedrealitytrends.com/augmented-reality/football-augmented-reality.html





Surveying the world of tomorrow -

Helsinki Finland 29 May - 2 June 2017

From digitalisation to augmented reality

#### AUGMENTED REALITY HEADS UP DISPLAY (HUD)





https://www.youtube.com/watch?v=IYIiYSce9Js



https://www.youtube.com/watch?v=iZg89ov75QQ

Platinum Sponsors:

esri

Trimble.

**11** of 15

Surveying the world of tomorrow -

Helsinki Finland 29 May - 2 June 2017

From digitalisation to augmented reality

#### **AUGMENTED REALITY ~ OCEANS**



#### **BRIDGE SOLUTION**

#### http://www.easymarine.it/augmented-reality/



12 of 15



Surveying the world of tomorrow -

Helsinki Finland 29 May - 2 June 2017

From digitalisation to augmented reality

#### **AUGMENTED REALITY ~ OCEANS**



### Published on Oct 31, 2016

eAR is a navigation software that integrates hydrographic charts data to the surrounding space vision using augmented reality. It offers the opportunity to evaluate, at your own discretion, all spaces in detail, in any visibility condition and with all relevant information.

https://www.youtube.com/watch?v=Z5n6clagmo4/







Surveying the world of tomorrow - Helsinki Finland

Helsinki Finland 29 May - 2 June 2017

From digitalisation to augmented reality

#### AUGMENTED REALITY ~ OCEANS HOLISTIC INTEGRATED SYSTEMS: MGDI; MARINE CADASTRE; MSP; LOS; NAVIGATION...





14 of 15

Platinum Sponsors:

Strimble.



Surveying the world of tomorrow -

Helsinki Finland 29 May - 2 June 2017

From digitalisation to augmented reality

## Marine Information Systems: Reality and Visions of Augmented Reality

Michael SUTHERLAND and Charisse GRIFFITH-CHARLES, Trinidad and Tobago



