IN THE WORKING WEEK 2017 Prosented at the fight multiply and a state of the sented at the fight multiply and a state of the sented at the s

Helsinki Finland 29 May - 2 June 2017

Surveying the world of tomorrow -From digitalisation to augmented reality





Surveying the world of tomorrow - Helsinki Finlan

Helsinki Finland 29 May – 2 June 2017

From digitalisation to augmented reality



National Technical University Of Athens School of Rural and Surveying Engineering

Review of the 3D Modelling Algorithms and Crowdsourcing Techniques - An Assessment of their Potential for 3D Cadastre

Maria Gkeli, Surveying Engineer, PhD Candidate NTUA Charalabos Ioannidis, Professor of Photogrammetry NTUA Chryssy Potsiou, Associate Professor NTUA, FIG President





Surveying the world of tomorrow - 🛛 🖁

Helsinki Finland 29 May – 2 June 2017

From digitalisation to augmented reality

Introduction

Current research trends:

- ✓ integration of the 3rd D / 4D Cadastre,
- ✓ adoption of automation
- ✓ low-cost but reliable procedures
- ✓ use of VGI procedures
- usage of modern IT tools and m-services for cadastral data acquisition

VGI geo-data-future

Internet-based automated photogrammetric solutions, for the 3D world

Crowd and each one of internet-users may be defined as a potential neo-photogrammetrists (Leberl, 2010).





Surveying the world of tomorrow -

Helsinki Finland 29 May – 2 June 2017

From digitalisation to augmented reality

3D Real World VGI Applications (1/2)

- I. Acquisition of 3D Information
 - OpenStreetMaps (2004)
 →huge potential in fulfilling the requirements of CityGML LOD1
- II. Acquisition of complete 3D Models
 - Google 3D Warehouse (2006)
 - user generated 3D models
 user must have a certain level of <u>3D modelling skills</u>





Platinum Sponsors:



Trimble.



Surveying the world of tomorrow -

Helsinki Finland 29 May – 2 June 2017

From digitalisation to avgmented reality

3D Real World VGI Applications (2/2)

III. Creation of 3D Models

- 3DVIA (Virtual Earth) and Building Maker (Google Earth) (2007)
 - ✓ Oblique images
 - ✓ Birds-eye images
 - ✓ User without 3D modelling skills
- Free-to-use 3D object repositories (Archive3D7, Shapeways8 etc.)
- OSM-3D, OSM Buildings, Glosm, OSM2World, KOSMOS Worldflier etc.

2D vectors + crowdsourced images \rightarrow 3D Building Reconstruction







Surveying the world of tomorrow - Helsinki F

Helsinki Finland 29 May – 2 June 2017

From digitalisation to augmented reality

Data Capturing

□ Tools → laser meters, terrestrial and/or aerial imagery, GPS or even terrestrial laser scanning

Included in modern smartphones multi-sensor-system

✓ In the Future...barometers, stereo cameras such as Kinect

→ images from sharing sites and social networks such as Flickr, Instagram, Panoramio, Picasa, Pinterest

□ 3D Modelling Software :

✓ Commercial (Agisoft)

 ✓ Free-to-use → low-cost alternative (Autodesk, 123D Catch or My3DScanner)



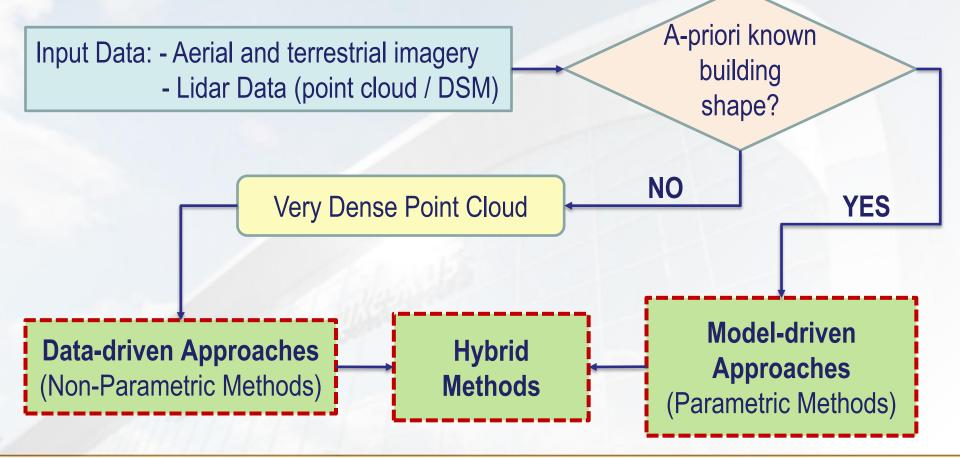


Surveying the world of tomorrow –

Helsinki Finland 29 May – 2 June 2017

From digitalisation to augmented reality

3D Reconstruction Methods





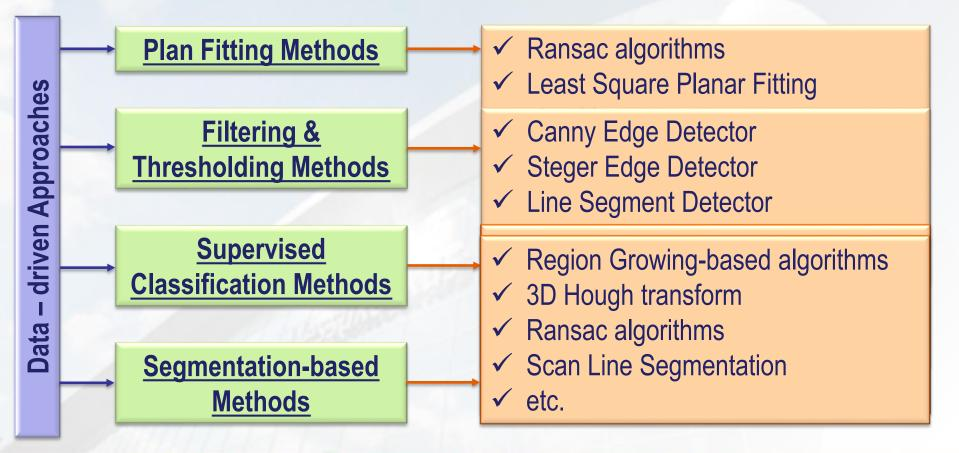


Surveying the world of tomorrow - Helsinki Fi

Helsinki Finland 29 May - 2 June 2017

From digitalisation to avgmented reality

Data-driven Approaches (Non-Parametric Methods)





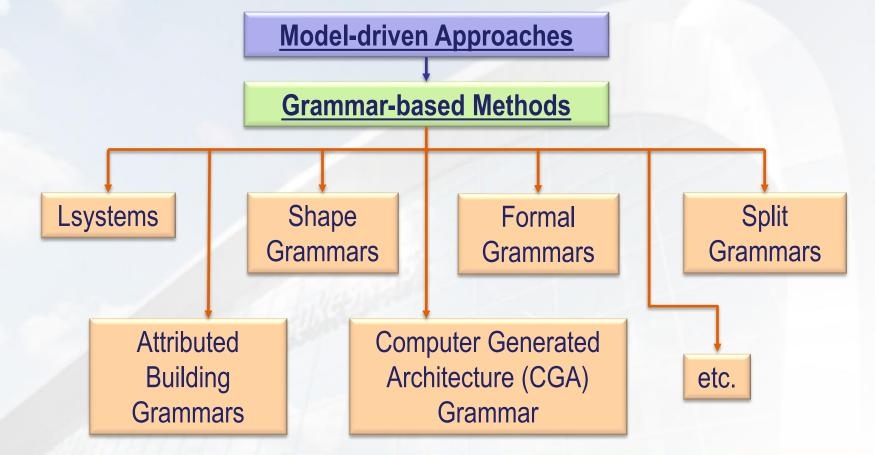


Surveying the world of tomorrow - Helsinki Finlan

Helsinki Finland 29 May – 2 June 2017

From digitalisation to augmented reality

Model-driven Approaches (Parametric Methods)







Surveying the world of tomorrow - Helsinki Finlo

Helsinki Finland 29 May – 2 June 2017

From digitalisation to augmented reality

VGI AS A DATA SOURCE FOR 3D RECONSTRUCTION

- VGI approach to photogrammetry poses additional challenges
- ✤ Modern software → deal with difficulties: ✓ unknown and varying focal length,

BUT common problems remain

- ✓ lighting changes, and
- ✓ incompatible images
- Main issues: Incomplete models
 - repetitive structures and symmetries → gross errors
 - models are not geo-referenced with appropriate accuracy
- Solution:
 - ✓ reconstruction of each cluster
 - ✓ digital cameras, consumer-grade single-frequency GNSS →
 Coarse Absolute Orientation





Surveying the world of tomorrow –

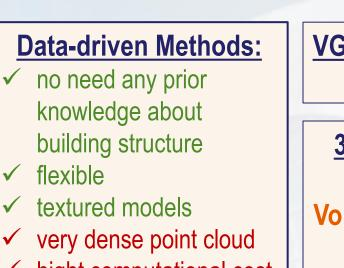
Helsinki Finland 29 May - 2 June 2017

From digitalisation to augmented reality

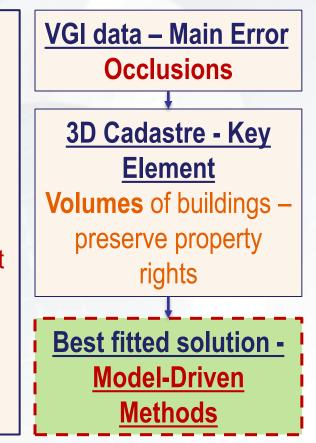
ASSESMENT OF CURRENT TECHNIQUES AND ALGORITHMS

Model-driven Methods:

- ✓ robust
- ✓ high computing speed
- ✓ cost effective
- topologically correct model output
- \checkmark less sensitive to noise
- ✓ no need for specific 3D modelling skills
- prior information about building shape
- ✓ Limited model library



- hight computational cost
- \checkmark sensitive to noise
- require specific 3D modelling skills
- \checkmark Topological errors





Platinum Sponsors:

Trimble



Surveying the world of tomorrow - Helsinki Finland 29 May - 2 June 2017

From digitalisation to augmented reality

Proposed Framework – Preliminary 3D Cadastre (1/2)

- Provision of the orthophoto with the areas under cadastral survey
- Demarcation of property boundaries by the right holders at real time on the basemap <u>Existence of ground plans?</u>
 - ✓ YES → Selection of property's footprint
 - ✓ NO → Digitizing a polygon Mobile application

- Provided either by volunteers or by professionals
- Demonstration videos of the mobile/web applications by NCMA
- Declaration of rights- Submission of supporting documents - Web application –
- Compilation of preliminary 2D crowdsourced cadastral maps, by right holders





Surveying the world of tomorrow - Helsinki Finland 29 May - 2 June 2017

From digitalisation to augmented reality

Proposed Framework – Preliminary 3D Cadastre (2/2)

> <u>3D BUILDING MODELS – 3D CADASTRE</u>

- Insertion and storage of 3D models into a cadastral platform Web application
- → Creation of 3D building model → Model-Driven Approach (Parametric modelling)–
 Mobile application

Help needed?

- Provided either by volunteers or by professionals
- Demonstration videos of the mobile/web applications by NCMA
- Insertion of additional information: building height, ridge type, images.
- → 3D Parametric reconstruction of the building
- → Texture needed? if YES → Texture mapping using collected images

Compilation of preliminary crowdsourced 3D building models by right holders





Surveying the world of tomorrow -

Helsinki Finland 29 May - 2 June 2017

From digitalisation to augmented reality

In-house developed application on Android (1/3)

- Self-developed open-sourced Mobile Application
 - ✓ 3D cadastral data acquisition
 - ✓ 3D visualization of real properties (LoD1)

Software tools:

- ✓ Visual Studio 2013 IDE
- ✓ ArcGIS Runtime SDK for .NET (100.0.0)
- ✓ Xamarin.Android
- ✓ JDK 8, Oracle
- ✓ ArcGIS Online Server
- Programming Language C#
- Test Device: (i) API level 19,
 (ii) Screen dimensions 5.25in

	LTE _ 92% 🗗 13:57	
3D Cadastre	Create Volume	
	Remove Volume	
and the second	Vertical View	
- 5.4	3D View	
	Sie -	
	TC I	
Contraction of the second	10	
	130	
Licensed For Developer Use Only		
1. 1.	Υποστηρίζεται από την Esri	
Floor:	Height:	



Surveying the world of tomorrow - He

Helsinki Finland 29 May - 2 June 2017

From digitalisation to augmented reality

In-house developed application on Android (2/3)

t; ⊿ 97% 2 14:58 3D Cadastre :	Floor = 4 Height = 3m	۲۳≝ ॣ 97% 1 5:00 3D Cadastre :
	Parametric	
Licensed For Developer Use Only	Modelling -	Licensed For Developer Use Only
Υποστηρίζεται από την Esri Floor: Height:	3D property Models	Υποστηρίζεται από την Esri Floor: Height:



Platinum Sponsors:

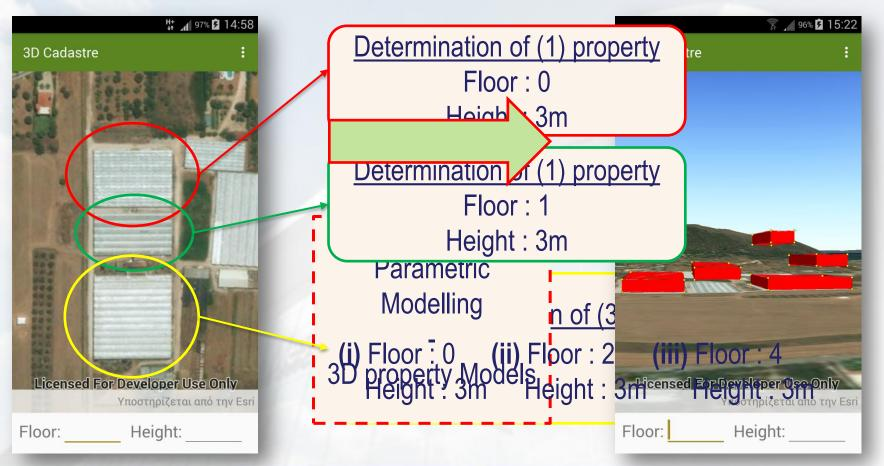
Strimble.



Surveying the world of tomorrow - Helsinki Finland 29 May - 2 June 2017

From digitalisation to augmented reality

In-house developed application on Android (3/3)







Surveying the world of tomorrow - Hels

Helsinki Finland 29 May – 2 June 2017

From digitalisation to augmented reality

CONCLUSIONS

A cost effective solution is required for the initial implementation of a FFP 3D Cadastre

Advantages:

- Citizens' participation decisive role of property owners
- Management of complex areas multiple levels of rights
- Cost effective and less time consuming solution usage of modern low-cost IT tools and m-services
- Guaranteed protection of properties
- ✓ Reliability
- Simplification of the procedures no need for specific 3D modelling skills
- Improvement of spatial planning and infrastructure development





Surveying the world of tomorrow -

Helsinki Finland 29 May – 2 June 2017

From digitalisation to augmented reality

Thank you for your attention!



