Photogrammetric Accuracy and Modeling of Consumer Cameras

Christoph Strecha Founder Pix4D



Pix4D

Founded 2011 10+ years of research High tech company

90+ employees ww 170+ resellers ww

Images to 3D

Customer orientation





Professional Mapping Drones



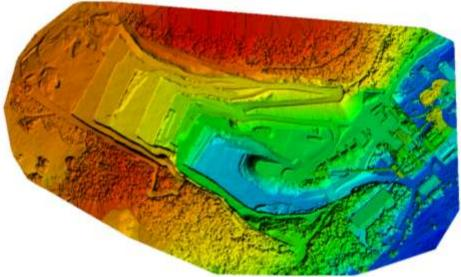


Professional Mapping Drones



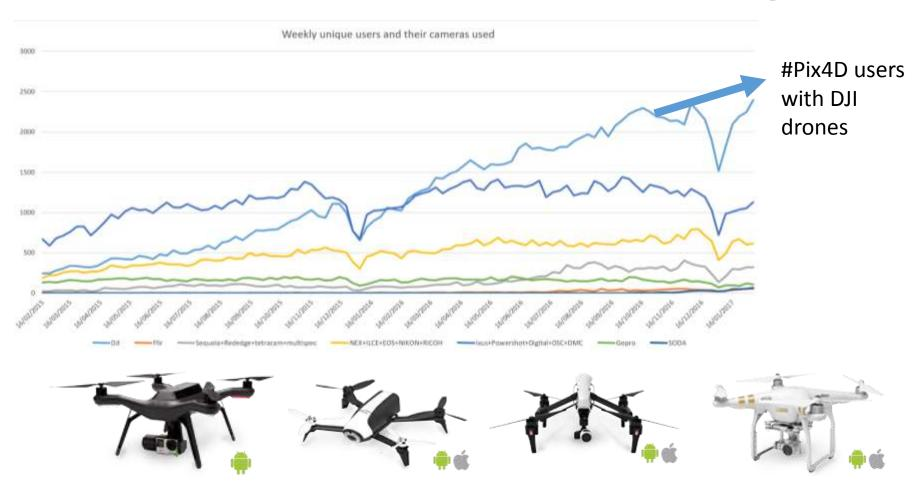
- \$15.000-\$30.000
- Accuracy 2-3 times GSD
- Accuracy usually 5 cm
- Established surveying tool








Consumer Drone Mapping



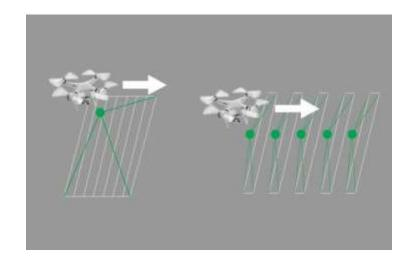
\$500 – \$5.000 What can one achieve in terms of accuracy?



Consumer Drones - Rolling Shutter



- Scan line capture of the image
- Leads to geometric distortions when cameras move



 Geometric distortion can be modelled with Pix4Dmapper





Experiments – EPFL innovation park

- Different drones at different speed
- 6 GCP's
- 6 verification points
- Compare results with and without rolling shutter modelling





Accuracy in Pix4Dmapper

Without rolling shutter modelling

With rolling shutter modelling

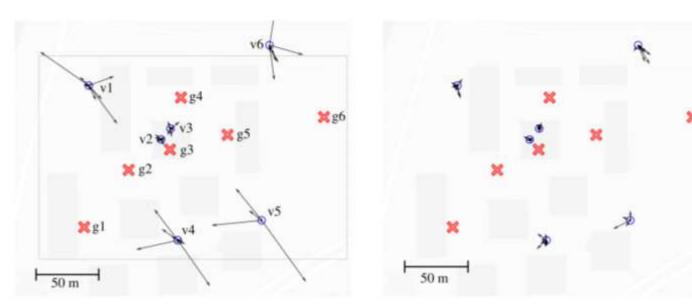


Figure 7. Error of the verification points, both for the reconstruction without (left) and with (right) the rolling shutter model. The red crosses depict the GCPs. The arrows are centered on the verification points and their lengths and directions show the X-Y error for each of the datasets listed in Tab. 3. The circle centered on each verification point shows the GSD in the same scale as the arrows. On the left image, the rectangle shows the contours of the flight path.



Processing Results

	Phantom 4	Phantom 4 with rolling shutter modelling	Inspire1 X5	Inspire1 X5 With rolling shutter modelling
Number of images	83	83	105	105
Estimated mean ground sampling distance (GSD)	2.66cm	2.68cm	1.62 cm	1.62cm
RMS error on GCP's in x,y,z [m]	0.730479 0.190999 0.830800	0.003781 0.001425 0.004223	0.132340 0.062856 0.047988	0.005115 0.011303 0.014894
RMS error on Validation points In x,y,z [m]	0.718848 0.567126 0.876571	0.038477 0.037323 0.102230	0.299248 0.097242 0.339609	0.052787 0.096158 0.080275
Drone speed from rolling shutter	n.a.	4.7 m/s	n.a.	5.1 m/s

- Because of the different focal length of Phantom4 and Inspire1 X5 the GSD is different
- Using Pix4D's explicit rolling shutter compensation the RMS errors on the validation points go down from 72cm to 17cm (Phantom4) and from 25cm to 7cm for the Inspire1



WORKFLOW

Flight-planning app





capture





WORKFLOW

Flight-planning app

Image-processing software







capture







Example – DJI Phanton 13 flights – 1800 images



