IN THE WORKING WEEK 2017 Prosented at the fight multiply and a state of the sented at the fight multiply and a state of the sented at the s

Helsinki Finland 29 May - 2 June 2017

Surveying the world of tomorrow -From digitalisation to augmented reality





Surveying the world of tomorrow - Helsinki Fi

Helsinki Finland 29 May – 2 June 2017

From digitalisation to augmented reality

3D Cadastral Parcels in South Africa Representing the Third Dimension in the South African Cadastral System

Lara Humby Supervised by Associate Professor Jennifer Whittal University of Cape Town South Africa





Surveying the world of tomorrow -

Helsinki Finland 29 May – 2 June 2017

From digitalisation to augmented reality

The Need for 3D in South Africa



Photo Credit: Ian Gallaher





Surveying the world of tomorrow - Helsinki Finland 29 May - 2 June 2017

From digitalisation to augmented reality

The International Need for 3D

Increased Need for Development Space
 Increasingly Complex Urban Environments

Previously unseen RRR Objects - capture with Clarity

Increase Tenure Security + Attract Investment
 Improve Land Use Management + Planning



Platinum Sponsors:

0

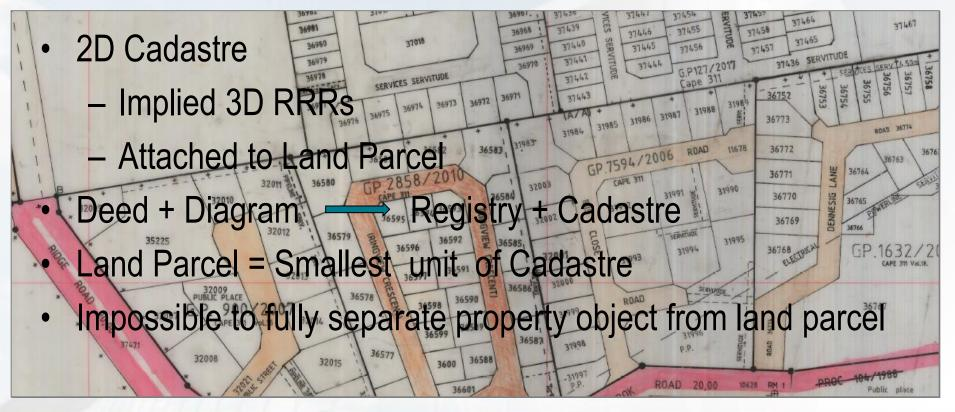


Surveying the world of tomorrow -

Helsinki Finland 29 May - 2 June 2017

From digitalisation to augmented reality

An Introduction to South African Property Law







Legal Tool	Limitations of this Tool
Condition Clause	 No geometric record of the property object Create complex, inaccessible title deed
Sectional Title Act	 Works well, but issues arise when defining participation quota Land is inherently tied to sectional title
Servitudes	 minor right in comparison with ownership no independence of ownership
Leasehold	 Timely to create and impermanent Dependent on surface parcel owner

Surveying the world of tomorrow -

Helsinki Finland 29 May – 2 June 2017

From digitalisation to augmented reality

Case Study 1: Malawi House







OFFICE COPY Duncan Bates Land Surveyors, Fish Hoek SHEET 2 OF 6 SHEETS S.G. No. D 844/2008 Approved 2 6 JAN 2009 Show allows for Surveyor-General Date ST. GEORGES STREET G N 1019 Dr 274.06.40 13,44 1.25.30 0.0 2.47 0.00-993 BUILDING 1 LANE 4,93m WICKBOOM ENCROACHMENT ENCROACHMENT DATA: 20,58 1017 SIDES METRES DIRECTIONS BG 0,93 181 25 30 HOSPITAL GH 13,42 272 58 10 \$ LANE нJ 0,39 1 13 30 22,93 COMMON JB 13,41 90 39 20 PASSAGE JD 2,32 1 13 30 1,26m 4,65 NOTES: 1. THE FIGURE ABCDEF REPRESENTS REMAINDER ERF 992 SIMON'S TOWN. 90.38.40 2. ALL MEASUREMENTS ARE GIVEN IN METRES. PART OF PART OF 16,02 3. ---- DENOTES PROJECTIONS ABOVE GROUND FLOOR LEVEL BEYOND E EATENNAL SURFACES OF BUILDINGS AT GROUND LEVEL. SECTION 4 SECTION 3 996 4. THE FIGURE BGHJ REPRESENTS A BALCONY OVERHANG ENCROACHMENT OVER St. GEORGES STREET, 9 SQUARE METRES IN EXTENT. 5. THE FIGURE BJDC REPRESENTS A BALCONY OVERHANG ENCROACHMENT OVER ERF 1019 SIMON'S TOWN, 26 SQUARE METRES IN EXTENT. DRILL HOLE IN BRICK; D, E, G, H - WALL CORNER; J - NO BEACON. ч. 7. THE LINE BX REPRESENTS THE EASTERN BOUNDARY OF WICKBOOM LANE. 8. FOR EXCLUSIVE USE AREAS, SEE SHEET 3. STEWART & ENGLE MALAWY HOUSE. D.H. BATES SIGNED LAND SURVEYOR DRAWING TITLE: 107 ARCADE OFFICES BLOCK PLAN 110 MAIN ROAD SCALE: 1/200 FIRST FLOOR PLAN FISH HOEK, 7975 5/12/2004 DATE

Surveying the world of tomorrow –

Helsinki Finland 29 May - 2 June 2017

From digitalisation to augmented reality

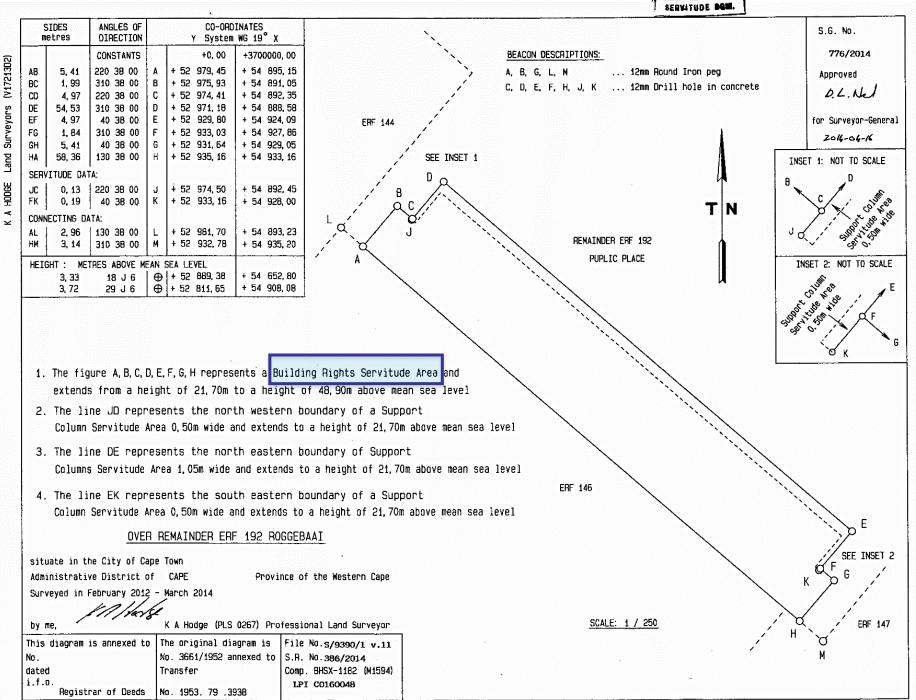
Case Study 2: Standard Bank Building



Images courtesy of Google Earth








Servitude Diagram No.776/2014

Surveying the world of tomorrow -

Helsinki Finland 29 May – 2 June 2017

From digitalisation to augmented reality



Images courtesy of Google Earth






Surveying the world of tomorrow -

Helsinki Finland 29 May – 2 June 2017

From digitalisation to augmented reality

The Need for 3D in South Africa



3D Cape Town CBD courtesy of the City of Cape Town



Platinum Sponsors:



Trimble.

Surveying the world of tomorrow -

Helsinki Finland 29 May – 2 June 2017

From digitalisation to augmented reality

Many thanks to my funders:

The South African Geomatics Institute



&

The Confederation of Southern African Surveyors (the CONSAS Foundation)



Platinum Sponsors:

Trimble

