Tarja Myllymäki and Tuomas Kautto (Finland)

Session Thursday, 1 June 14:00-15:30 ISS (Inspirational Short Session) Tools in Land Governance, Climate Change and the Cadastre

> Surveying the world of tomorrow -From digitalisation to augmented reality



















Surveying the world of tomorrow -



















Surveying the world of tomorrow -

Helsinki Finland 29 May - 2 June 2017

Interoperability regulations' influence on different sectors can be conflicting




















Surveying the world of tomorrow -











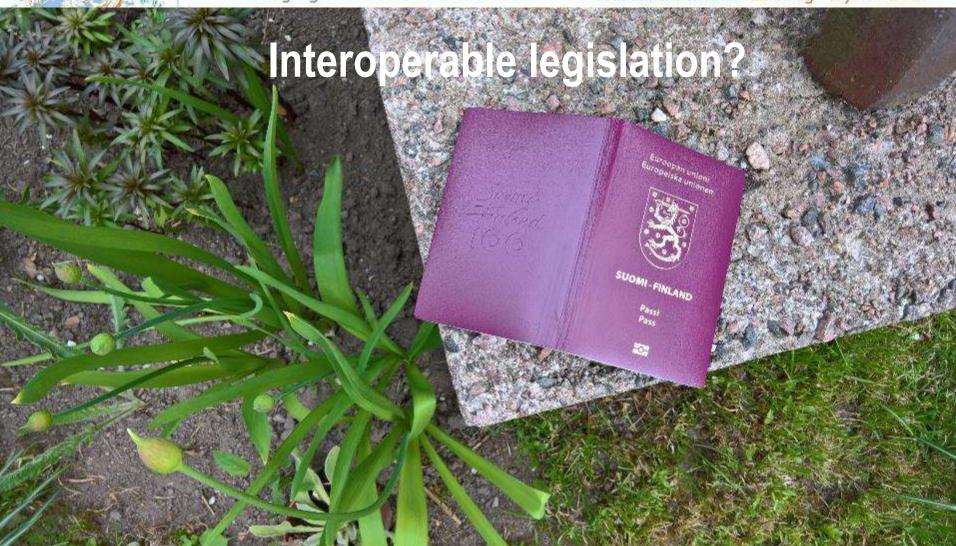








Surveying the world of tomorrow -



















Surveying the world of tomorrow -

Helsinki Finland 29 May - 2 June 2017







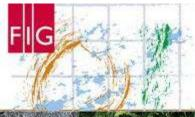




Platinum Sponsors:







Surveying the world of tomorrow -

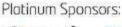





























Platinum Sponsors:







Surveying the world of tomorrow -

Helsinki Finland 29 May - 2 June 2017

We need understanding between human beings



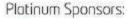
where computers and software are only tools to conduct the process

















Surveying the world of tomorrow -

Helsinki Finland 29 May - 2 June 2017

From digitalisation to augmen

Vision, Strategy, Policies, Programmes

Thank you!

More ideas and figures in the paper.

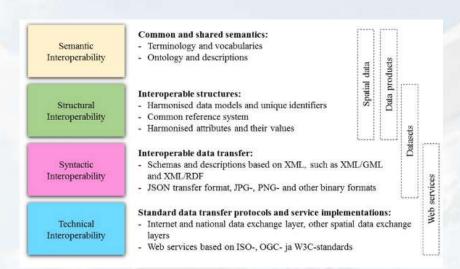


Figure 3. Viewpoints of the interoperability in the national reference architecture for spatial data

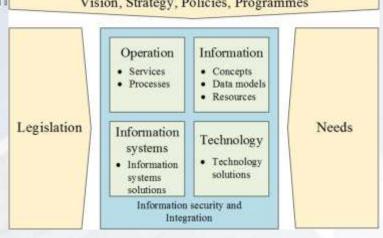


Figure 2. Enterprise Architecture approach in public sector

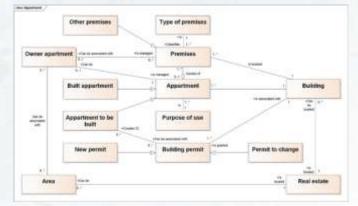


Figure 6. Example of conceptual model













