

Know Edge Limited Location Information Innovation

How Big is Global Insecurity of Tenure?

Dr Robin McLaren Know Edge Ltd, UK

FIG WORKING WEEK, CHRISTCHURCH NZ, MAY 2016, SESSION TS07A



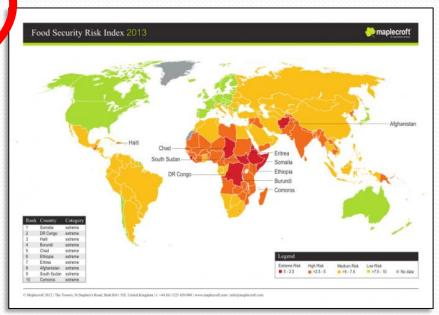
How can we obtain information on the excluded?

The Cadastral Divide

70% world's population have no access to formal Land

Administration services

Only 25% or the 6 billion land parcels worldwide are formally registered and have robust security of tenure.



Source: http://reliefweb.int/map/world/world-food-security-risk-index-2013

Tenure insecurity has a knock on effect on sustainable cities, climate change management, food security, poverty alleviation and more.

Where did this statistic come from?



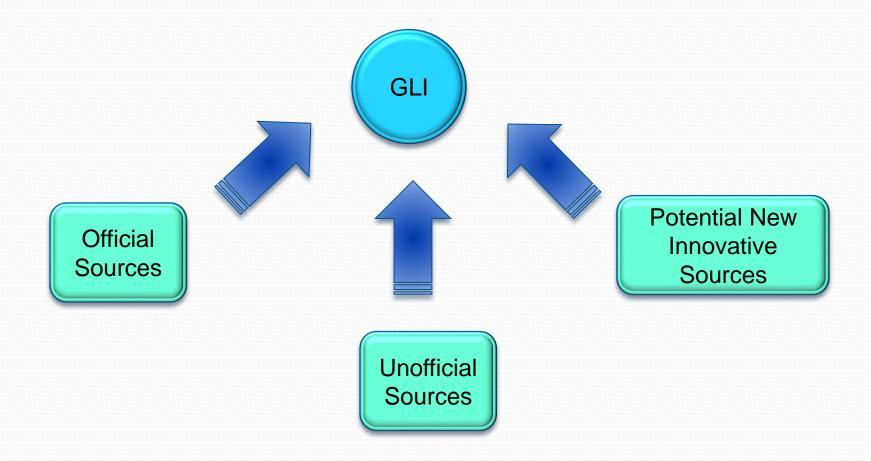
©Know Edge Ltd

The Source of the Statistic

- Willie Zimmermann, in conjunction with UN-FAO, had an educated guess at the figure.
- I then published the caveated statistic in my 'Crowdsourcing support of Land Administration' paper in 2011.
- The statistic has now become a de facto standard that is quoted globally.
- This is the best we have!



Sources of Land Information






Official Sources of Land Information

Enabling and accelerating land administration systems

Fit-For-Purpose Land Administration

- Flexible
- Inclusive
- Participatory
- Affordable
- Reliable
- Attainable
- Upgradeable



Official Sources of Land Information

Enabling and accelerating land administration systems

Mobile Application to Secure Tenure (MAST) USAID Pilot Project in Tanzania

An easy-to-use, open-source mobile application that can capture the information needed to issue formal documentation of land rights.



Source: USAID

Official Sources of Land Information

Enabling and accelerating land administration systems

- Land professionals / NGOs train trusted intermediaries in communities.
- Self-organize into collaborating networks.
- Intermediaries could be shared with other information services, e.g. health and agriculture.
- Land rights simply a bi-product of other services, e.g. microfinance, micro-insurance.



Source: www.flikr.com



The Citizen Crowd

The Citizen as a Sensor

Capturing evidence of land rights

Robin McLaren (2011)

Report **November 2011**

RICS RESEARCH

Crowdsourcing Support of Land Administration

A new, collaborative partnership between citizens and land professionals



RICS the mark of property professionalism workwide

rics.org/research

New Initiatives Delivering Unofficial Land Rights Information

- Rights Resources Initiative
- Rainforest Foundation UK
- BRAC
- The Indigenous Peoples Alliance of the Archipelago (AMAN)
- Habitat for Humanity
- Open Tenure (SOLA)
- Landmapp
- Cadasta
- STDM





Source: http://uwnews.org

Unofficial Sources of Land Information

Landmapp - Delivering affordable land tenure mapping to rural communities



Linking smallholder tenure and productivity




First pilot in Ghana with Kuapa Kokoo

14



But how can we engage with communities and convince them to contribute – what is the incentive?



Build communities

- Outreach through building a community.
- A good example is UNICEF uReport in Uganda.
- A free SMS-based system that allows young Ugandans to speak out on what's happening in communities across the country, and work together with other community leaders for positive change.

Outreach through existing information services

 Connect to existing information service infrastructure, e.g. health or agriculture.



Source: http://africagreenmedia.co.za

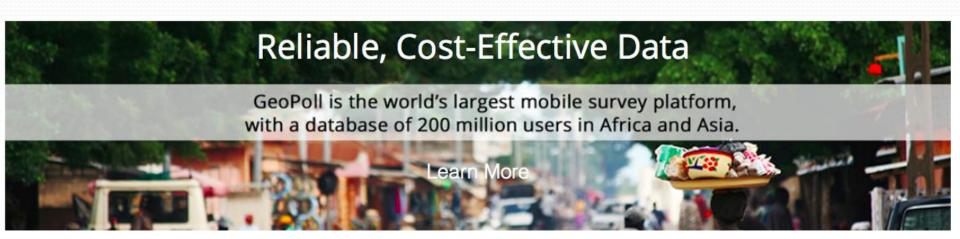


Source: https://www.betterhealth.vic.gov.au

Market research with SMS surveys

 Arrange SMS based surveys through mobile service providers.





Property Valuation

Mobile Phone Users

Micro-financing

Mortgages

Addresses

Business Register



Agricultural **Grants**

Property Tax

Social Security

Environmental Constraints

School Registers

Census

Marketing **Campaigns**

Crowdsourcing information from satellite imagery

South Sudan: Food security **⊞**3 **9**0 **8**0 Sign In Help us find... Permanent dwelling Permanent dwellings include tukuls (circular-shaped local homes) and concrete block buildings. Tukuls have cone-shaped tops and a shadow will be visible due to its height. Many tukuls have been burned down in this area due to conflict. Do NOT tag burned-down dwellings. Burned dwellings will lack a shadow (height) and the usual cone shape. Traditional round tukuls are an example of Permanent dwellings include structures Traditional tukuls are round in shape a permanent dwelling in South Sudan with thatch roofs or metal roofs

Facebook has used its AI tools to identify human-made structures in 20 countries

- Facebook has announced it will make highly detailed maps of places where it believes people are living available to the public later this year.
- 14.6 billion satellite images analysed covering 20 countries.
- Resulted in 350TB of data with a spatial resolution of 5m.
- Inform its Internet.org initiative



Can we identify evidence of longer term investments that indicate greater security of tenure?



Terracing



Crop Planting



Tree Planting



Source: http://www.wri.org/blog/2015/05/regreening-africa-could-help-stem-tide-migration

Irrigation



Source: http://www.desiledger.com/photo/farmer-waters-cucurbit-field-with-traditional-method-called-furrow-irrigation-21659.html

Fence Building



Source: http://www.alamy.com/stock-photo/boma-

fence.html



<u>Urban Sensing: Beyond Science</u>

Interactive 12 metre D-Tower in Doetinchem, the Netherlands.

Activated by responses to a website that surveys the mood of the townspeople.

Fearful: yellow

In love: red

Source: Communications of the ACM, March 2008

The Robot Crowd

Exploration & Mapping with Autonomous Robot Teams



Source: http://mags.acm.org/communications/201303#pg1



Know Edge Limited

Location Information Innovation

Contact Information:

Mobile: +44 7803 163137

Email: robin.mclaren@KnowEdge.com

Twitter: @knowedgeltd

Skype: robinmclaren Edinburgh, Scotland