The Initial Model of Assimilation of the Customary Land Tenure System into the Indonesian Land Tenure System: The Case of Kasepuhan Ciptagelar, Indonesia

> Rizqi Abdulharis Kurdinanto Sarah S. Hendriatiningsih Andri Hernandi



Sponsored by
Office of Deputy of Surveying, Measurement an
Mapping, Indonesian National Land Agenc
2. Head of East Kalimantan National Land Agenc
Peningl Office I. Wenny Numawar Men

## Content

- Introduction
- · Customary Land Tenure System
- · Indonesian Land Tenure System
- Analysis
- Lesson Learned



Surveying and Cadastre Research Division Faculty of Civil and Environmental Engineering Institut Teknologi Bandung Sponsored by: Office of Deputy of Surveying, Measurement and Mapping, Indonesian National Land Agency 2. Head of East Kalimantan National Land Agency


#### Introduction

#### Customary land:

- · Preserve natural resources
- · Lead to sustainable development

#### In Indonesia:

 Agrarian Principle Law/Basic Agrarian Law/Undang-Undang Pokok Agraria based on Customary Law



Sponsored
. Office of Deputy of Surveying, Measurement:
Mapping, Indonesian National Land Age
2. Head of East Kalimantan National Land Age

#### Introduction

In Indonesia, on the other hand:

- Existed 23 customary regions
- Each with different customary land arrangement
- 4 types of customary land tenure: colonised communal, nomadic communal, private and aristocratic customary land tenure
- · Not clear which arrangement that is adopted




Surveying and Cadastre Research Division Faculty of Civil and Environmental Engineerin Institut Teknologi Bandung Office of Deputy of Surveying, Measurement and
 Mapping, Indonesian National Land Agency
 Head of East Kalimantian National Land Agency
 Regional Office, Ir. Wenny Rusmawar Idrus


# Kasepuhan Ciptagelar

#### **Brief Facts**


- Moving 11 times in 1,387 years
- Live within area of National Park of Mount Halimun-Salak
- Descendant of nobles and armies of Hindu Kingdom of Sundanese Pajajaran in Pakuan, Bogor
- Lead by Abah Anom, 8<sup>th</sup> generation of leader
- Customary centre of Kasepuhan Banten Kidul
- Extent: 70,000 ha, opened between 1902-1942







Sponsored by: 1. Office of Deputy of Surveying, Measurement and Mapping, Indonesian National Land Agency 2. Head of East Kalimantan National Land Agency





Surveying and Cadastre Research Division Faculty of Civil and Environmental Engineering Institut Teknologi Bandung

Sponsored by:

1. Office of Deputy of Surveying, Measurement and
Mapping, Indonesian National Land Agency
2. Head of East Kalimantan National Land Agency
Regional Office, Ir. Wenny Rusmawar Idrus



Surveying and Cadastre Research Division Faculty of Civil and Environmental Engineerin Institut Teknologi Bandung

Sponsored by:

1. Office of Deputy of Surveying, Measurement and
Mapping, Indonesian National Land Agency
2. Head of East Kalimantan National Land Agency
Regional Office, Ir. Wenny Rusmawar Idrus



Surveying and Cadastre Research Division Faculty of Civil and Environmental Engineering Institut Teknologi Bandung

Sponsored by:

1. Office of Deputy of Surveying, Measurement and
Mapping, Indonesian National Land Agency

2. Head of East Kalimantan National Land Agency
Regional Office, Ir. Wenny Rusmawar Idrus



Surveying and Cadastre Research Division Faculty of Civil and Environmental Engineering Institut Teknologi Bandung

Sponsored by

1. Office of Deputy of Surveying, Measurement and
Mapping, Indonesian National Land Agency
2. Head of East Kalimantan National Land Agency
Regional Office, Ir. Wenny Rusmawar Idru:




Surveying and Cadastre Research Division Faculty of Civil and Environmental Engineering Institut Teknologi Bandung


Sponsored by

1. Office of Deputy of Surveying, Measurement and
Mapping, Indonesian National Land Agency

2. Head of East Kalimantan National Land Agency
Regional Office, IT, Wenny Rusmayar Idury









Sponsored b

1. Office of Deputy of Surveying, Measurement ar
Mapping, Indonesian National Land Agen

2. Head of East Kalimantan National Land Agen
Regional Office, It. Wenny Rusmawar Idn



Surveying and Cadastre Research Division Faculty of Civil and Environmental Engineering Institut Teknologi Bandung


Sponsored by:

1. Office of Deputy of Surveying, Measurement and
Mapping, Indonesian National Land Agency


2. Head of East Kalimantan National Land Agency
Regional Office, Ir. Wenny Rusmawar Idrus











Sponsored by:
 Office of Deputy of Surveying, Measurement and
 Mapping, Indonesian National Land Agency
 Head of East Kalimantan National Land Agency
 Regional Office, Ir. Wenny Rusmawar Idrus



Surveying and Cadastre Research Division Faculty of Civil and Environmental Engineering Institut Teknologi Bandung

Sponsored by 1. Office of Deputy of Surveying, Measurement an Mapping, Indonesian National Land Agenc 2. Head of East Kalimantan National Land Agenc Regional Office, Ir. Wenny Rusmawar Idru

# Kasepuhan Ciptagelar

#### **Land Tenure System**

- · Land tenure type: nomadic customary land tenure
- Land tenure super-classes: cultivation and noncultivation
- Non-cultivation: Leuweung Titipan (entrusted forest), Leuweung Tutupan (forbidden forest) and Leuweung Garapan (production forest)
- · Cultivation: customary and private land
- Customary land sub-classes: centre of cultural activities, plantations (rice, corn, etc) and dwelling



Sponsored by


1. Office of Deputy of Surveying, Measurement an
Mapping, Indonesian National Land Agenc

2. Head of East Kalimantan National Land Agenc
Regional Office, Ir. Wenny Rusmawar Idru

# **Indonesian Land Tenure System**

#### **Principle**

- Land management and administration act: Basic Agrarian Law, Forestry Law, Coastal Management Act and Land and Building Taxation Act
- Basic Agrarian Law Principle 1: Land ~ Earth's Surface
- Basic Agrarian Law Principle 2: Land is authorised to State
- Land Registration: German/Swiss system (Land Book)



 Office of Deputy of Surveying, Measurement an Mapping, Indonesian National Land Agence
 Head of East Kalimantan National Land Agence

## **Indonesian Land Tenure System**

### **Distinction w/Customary Land Tenure System**

- Vertical separation: Separating management land and property
- Individualisation of land tenure: lead to deterioration of cultural value on land



Surveying and Cadastre Research Division Faculty of Civil and Environmental Engineerin Institut Teknologi Bandung Sponsored by 1. Office of Deputy of Surveying, Measurement an Mapping, Indonesian National Land Agenc 2. Head of East Kalimantan National Land Agenc


# Analysis

- Land tenure system of Kasepuhan Ciptagelar is out of the formal system
- Conflict of interest w/ National Park
- Right of Collecting Forestry Product and Right of Opening-up Land could not be converted into Freehold and no detailed regulation for implementation
- Land has been exploited in a good manner before Indonesia exist

# Surveying and Cadastre Research Division 1. Office of Deputy of Amount of Mapping, Ind. Faculty of Civil and Environmental Engineering 1. Head of East Kalling Resional Office Resional Offi


#### **Lessons Learned**

- Statement on the protection of customary land, in particular communal one
- Integrated management of land (or even integrated land law!)
- Identification of customary land tenure: initial proof of ownership, its conversion and integration to formal SOP on Land Registration
- Consider adoption of adverse possession principle



The Initial Model of Assimilation of the Customary Land Tenure System into the Indonesian Land Tenure System: The Case of Kasepuhan Ciptagelar, Indonesia

> Rizqi Abdulharis Kurdinanto Sarah S. Hendriatiningsih Andri Hernandi



Sponsored by:
 Sponsored by:
 Sponsored by:
 Mapping, Indonesian National Land Agency
 Head of East Kalimantan National Land Agency
 Regional Office, Ir. Wenny Rusmawar Idrus