Land use control and property registration in Germany–procedures, interrelationships, IT systems

I a mainz

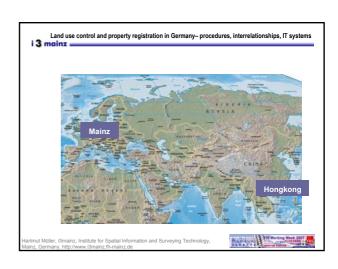
Land use control and property registration in
Germany– procedures, interrelationships, IT systems

Hartmut Müller and Mirko Siebold

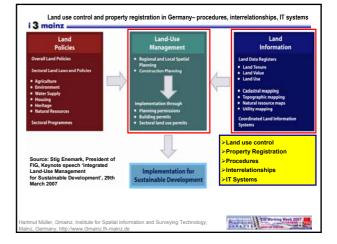
FIG Working Week 2007 - Strategic Integration of Surveying Services


Hong Kong SAR, China, 13-17 May 2007

TS 7D – SDI for Land Management (TS 46)



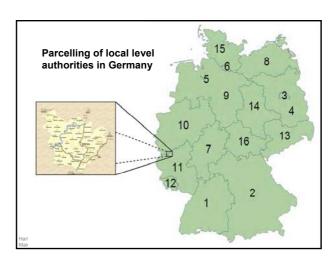


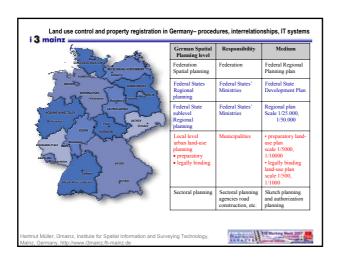


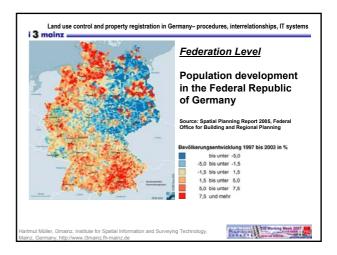







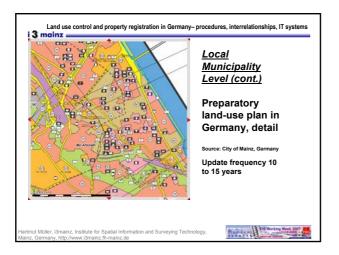







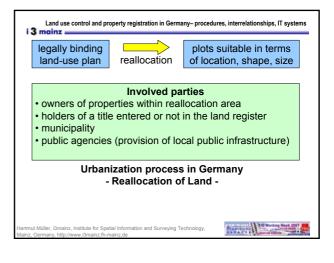


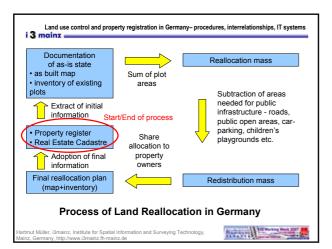







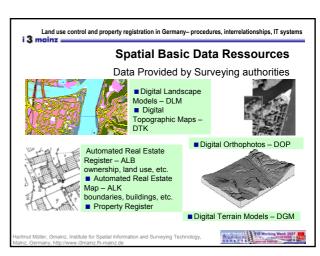


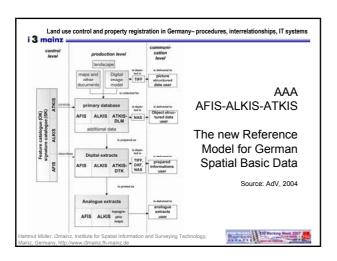







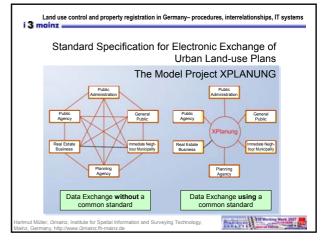














Land use control and property registration in Germany– procedures, interrelationships, IT systems i 3 mainz

- Land development in urban areas under control by strict urban land-use and building regulations
- Provision of new urban land in the responsibility of municipalities
- Reallocation procedures for the rearrangement of land parcels according to the legally binding land-use plans
- Redistribution of the new parcels to the owners
- Update of property registration
- Participation of citizen and involved agencies in the planning process
- Development of German SDI in conformance with INSPIRE
- Emerging use of WWW technology

Principles of Urban Planning and property registratioin Germany

Summary

Hartmut Müller, i3mainz, Institute for Spatial Information and Surveying Technology, Mainz, Germany, http://www.i3mainz.fh-mainz.de



Land use control and property registration in Germany– procedures, interrelationships, IT systems

- Built up of an efficient Spatial Data Infrastructure has to consider the specific conditions of the given political and governmental system, ex.: the German political system of federalism
- 2. In the context of Spatial Information Management the interrelation of spatial planning, of land registry and of real estate cadastre plays a major role
- 3. The adoption of IT standards (OGC, ISO, WWW, etc.) is a driving force for the implementation of SDIs and will continue to play this role in the near future

Hartmut Müller, i3mainz, Institute for Spatial Information and Surveying Technology,



Some Conclusions