




In the last few decades a research activity in geodesy has been dynamically growing. It is caused by such factors as the appearance of new methods of observations and improvement of old ones as well as a development on their basis new instruments, techniques and technologies

The analysis of scientific publications on geodesy has allowed following up implementation dynamics of research activities in this field, revealing more actual areas, and evaluating the most significant achievements


The Abstract Journal "Geodeziia i aerofotos'emka" (Geodesy and Aerial Photography) is an information leader of scientific editions in Russia.






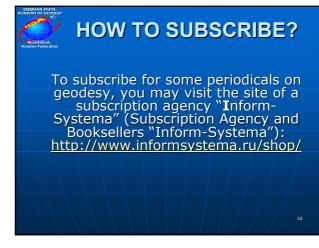
















Surveying, Cartography and Mine Surveying;
Land Management, Land Cadastre and Real Estate
Cadastre, Forestry Management;
Geoinformation; Environmental Monitoring,
Geoecology and Remote Sensing of the Earth;
Geology, Geophysics, Geodynamics and
Geochemistry; Customized Instrumentation and
Metrology

Terchoical sessions: 23

Technical sessions: 23 Number of presentations: 500 Proceedings: 9 volumes on paper and CD-ROM







