European Position Determination System (EUPOS®)

Georgi MILEV, Bulgaria, Gerd ROSENTHAL, Germany and Keranka VASSILEVA, Bulgaria

Key words:

ABSTRACT

The project EUPOS is an initiative to establish a uniform DGNSS basis infrastructure in Central and Eastern Europe. The main goal of EUPOS is a multifunctional regional application (15 countries involved) of DGNSS. A network of active reference stations providing position accuracy from 1-3 m to the 1 cm and better will be established on the base of the common reference frame ETRS89, unified data formats and international standards. The EUPOS is a system and service for realization of GNSS applications to meet requirements of wide spectrum of users. The founded Steering Committee coordinates the project activities. Different stages of the up-to-now project development have been outlined.

European Position Determination System (EUPOS®)

Georgi MILEV, Bulgaria, Gerd ROSENTHAL, Germany and Keranka VASSILEVA, Bulgaria



1. GENERAL

DGNSS systems are an important element for the effective modern multifunctional realization of GNSS. Such systems are being established in many counties of Europe and other parts of the world. The European Positioning Determination System (EUPOS) is a system of that kind for the countries in Central and Eastern Europe (CEE). It is based on the ground of the up-to-now development of these systems and on the base of the future development of GNSS. Information about the activities already accomplished on the project preparation of this system is presented here.

2. CORE OF THE EUPOS - DGNSS SYSTEM FOR CENTRAL AND EASTERN EUROPE

- The project European Positioning Determination System (*EUPOS*®) is an initiative with the aim to establish a uniform multifunctional DGNSS basis infrastructure in Central and Eastern Europe (CEE) on the base of the common reference frame ETRS89, unified data formats and international standards.
- EUPOS is a regional extension compatible to the running "German National Survey Satellite Positioning Service" SAPOS[®]. Existing European infrastructures will be took into account, particularly EUREF as a fundamental realisation of the ETRS89.
- EUPOS will provide DGNSS correction data based on a network of permanent GNSS reference stations for real time positioning and navigation as well as GNSS observation data for post processing positioning
- EUPOS will be able to support precise positioning and navigation with high accuracy (metre, sub-metre, centimetre in real time and centimetre and subcentimetre in post processing) as well as with guaranteed availability and quality.
- *EUPOS* is a system and service for realisation of GNSS applications to meet requirements of a wide spectrum of users.
- As a regional GNSS realization *EUPOS*[®] would be able to support GALILEO and EGNOS.

3. PREPARATION STATE OF THE PROJECT

3.1. Scope of the Project

14 Central and Eastern European countries:
 Republic of Bulgaria, Republic of Croatia, Czech Republic, Republic of Estonia,
 Republic of Hungary, Republic of Latvia, Republic of Lithuania, Republic of Macedonia, Republic of Poland, Romania, Serbia and Montenegro, Slovak Republic,
 Republic of Slovenia and Russian Federation

and

advisory the states Berlin and Hamburg of the Federal Republic of Germany are involved (figure 1, table 1).

Country	Area [km²]	Number of reference stations
Bulgaria	110,950	23
Croatia	55,540	11
Czech Republic	78,870	16
Estonia	45,220	10
Hungary	93,030	19
Latvia	64,600	13
Lithuania	65,300	13
Macedonia	25,330	8
Poland	323,520	75
Romania	237,500	48
Serbia	88,360	18
Slovak	49,035	10
Republic		
Slovenia	20,270	8
Sum	4,256,625	272
Russian	17.075.000	150 (will cover only some main
Federation		regions)
Total Sum	topical not specified	422

 Table 1: Number of planned and available reference stations including existing infrastructures

- Surface covered area of more than 10 million km²
- Locations of the active permanent reference stations are selected in the particular countries as distance between reference stations are about 70 km. (Except Slovenia 50 and Macedonia 60)

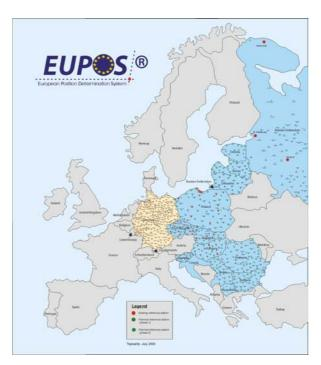


Fig. 1: Planned and available *EUPOS*® reference stations

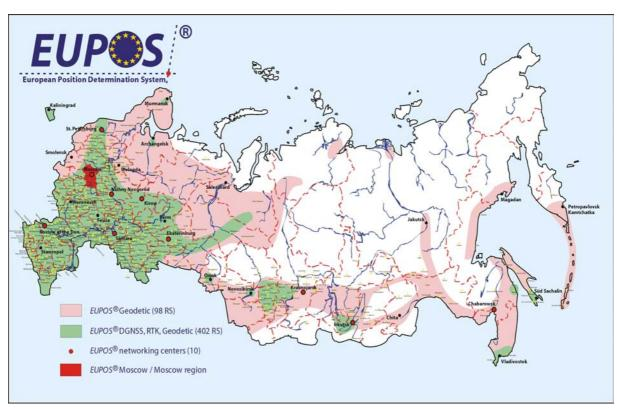


Fig. 3: Planned and available *EUPOS*® reference stations in the Russian Federation

3.2. Organisational structure

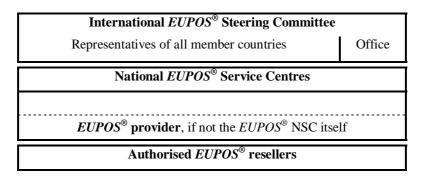


Table 2: *EUPOS*® organisational structure

3.3. Technical specifications

- Uniform world-wide unlimited usable standards, guaranteed downward compatibility in cases of further development give equal opportunities and investment security to industry, users and provider
- Galileo (duty), NAVSTAR-GPS (first: duty, later: option), GLONASS (option)
- *EUPOS* DGNSS correction data obtained to the European Terrestrial Reference System 1989 (ETRS89)
- Strive for availability of at least 99 % per annum
- One standard medium for all sub-services: Internet
- Optional medium radio for *EUPOS* real time sub-services
- Individual absolute calibrated GNSS antennas at *EUPOS* reference stations only
- One data format to provide *EUPOS* correction data: RTCM-EU
- Cross-border networking reference stations to provide area correction parameters (FKP)

EUPOS[®] sub-services:

Sub-service *EUPOS*® DGNSS

DGNSS correction data for real time or post processing applications by code and code-phase measurements with an accuracy of 3 m up to 0.5 m and better.

Sub-service EUPOS® Network RTK

DGNSS correction data for precise real time position determination by carrier phase measurements with an accuracy of about two centimetres.

Sub-service *EUPOS*[®] **Geodetic**

DGNSS post processing applications by phase measurements in static or kinematic with centimetre up to sub-centimetre accuracy.

TS11 – Positioning and Measurement Techniques and Practices I – GNSS Networks Georgi Milev, Gerd Rosenthal and Keranka Vassileva

TS11.1 European Position Determination System (EUPOS)

Possible sources of the project funding are for example different programmes of EC:

- EFRE for all countries which become members of EU from 01.05.2004
- ISPA for EU candidate countries Bulgaria and Rumania
- PHARE for West-Balkan countries
- TACIS for the Russian Federation

3.4. Deadlines

- Project preparation 1,5 years. It is expected the preparation phase to be finished to the middle of 2005.
- 2,5 years are foreseen from the start of the project to its final realisation.

4. STATE AND APPROACHES OF PROJECT DEVELOPMENT

- The work on the project preparation is based on regular workshops and ISC meetings, and adoption of respective resolutions and their implementation.

4.1. Workshops and resolutions

<u>1st Workshop on Multifunctional GNSS Reference Station systems for Europe, Berlin, 4-5 March 2002 (Founding Committee established)</u>

1st EUPOS ISC conference held in Warsaw, Poland, 2-3 July 2002

2nd EUPOS ISC conference held in Sofia, Bulgaria, 5-6 November 2002

3rd EUPOS ISC conference held in Riga, Latvia, 10-11 June 2003

2nd EUPOS® Workshop, Berlin, Germany, 20-21 November 2003

4th EUPOS ISC conference held in Berlin, Germany, 22 November 2004

4.2. Approaches and activities for EUPOS development

- Implementation of the resolutions of the workshops and ISC
- Preparation of a project for *EUPOS* development,
- Realisation of Pilot projects,
- Establishment of an organisational structure,
- Finding of sources and funds, realisation of contacts, popularisation of *EUPOS*
- Part of the mentioned activities is in progress.

The works on the project are accomplished as well within the framework of the regular activities of the Office for Outer Space Affairs (OOSA) of UN, Vienna. The further development of the project has been included in the recommendations of the Vienna Workshops and of the Action Team of the Committee on the Peaceful Uses of Outer Space

(COPUOS) for implementation of recommendation no. 10 of UNISPACE III on GNSS and GNSS Experts of UN/USA.

Contacts with EC, ESA representatives have been established at the Conference "Galileo for an enlarge Europe" this year in Warsaw and in Brussels as follows:

EC/GALILEO/EUPOS Brussels meeting:

- 1st meeting with GALILEO Joint Undertaking (GJU), Brussels, Belgium, November 12th, 2003
- 1st meeting with European Commission, EuropeAid Co-operation Office, Brussels, Belgium, November 12th, 2003

Popularization of the Recommendations

- Informing a large scope of specialists by respective publications and reports. Presentations have been given at a number of international meetings and forums, in national and other issues
- Proposals for implementation of the OOSA Recommendations from different international and other organisations by their accepting in the topics and recommendations of the organised symposia and other scientific events.

4.3. Approaches and activities for realisation of Pilot projects

- Important background for the entire project realisation
- 3-5 pilot projects (Sofia, Budapest, Riga, Moscow) have been foreseen for realisation as some of them are in progress
- Provisional number of the reference stations is 4-5 stations per pilot project.
- Funding
- governmental, municipal and private sources,
- industry (equipment, software and technologies),
- other non-participating in the project countries,
- public institutions and other resources.

4.4. Preparation of a project for EUPOS development

Resolution of the 2nd *EUPOS®* Workshop, Berlin, Germany, 20-21 November 2003 recommends:

- To put the *EUPOS* project into effect, applications are to be submitted for an umbrella project and, as soon as possible, for implementation-related projects.

5 CONCLUSION

- The multifunctional DGNSS European Positioning Determination System *EUPOS®* and the development of the *EUPOS* project is based on the correct concept, reliable ground, organization and intensive work up-to-now. It becomes popular and a lot of competent institutions support it.
- The preparation phase is advanced.

 $TS11-Positioning \ and \ Measurement \ Techniques \ and \ Practices \ I-GNSS \ Networks \ Georgi \ Milev, \ Gerd \ Rosenthal \ and \ Keranka \ Vassileva$

TS11.1 European Position Determination System (EUPOS)

7/8

- For further preparation of *EUPOS* project it should be accomplished the proposals given above in item 4.
- Substantial progress in the preparation phase of *EUPOS* and as a whole,

Further development and realisation of *EUPOS* is of a great many-side importance.

REFERENCES

Milev, G., K. Vassileva, G. Rosenthal, I. Fejes. Progress achieved in the preparation of EUPOS. Joint meeting of action team on gnss and Gnss experts of UN/USA regional workshops and International meeting. 8-12 december 2003, Vienna, Austria.11. http://www.oosa.unvienna.org/SAP/gnss/joint2003/presentations/)

Rosenthal, G. Bericht des EUPOS ISC. *EUPOS*® - Multifunctional GNSS reference station systems for Europe. 2nd Workshop, 21 - 22 November 2003, Berlin, Germany, 15.

CONTACTS

Prof. Dr. Eng. Georgi Milev Bulgarian Academy of Sciences Central Laboratory for Geodesy Bulgaria, 1113 Sofia Acad. G. Bonchey Str., Bl. 1

phone: +35 92-870 04 06, 979 24 07,

mibile: 0888 847 292 fax: +35 92-72 08 41 e-mail: milev@bas.bg

Assoc. Prof. Dr. Eng. Keranka Vassileva Bulgarian Academy of Sciences Central Laboratory for Geodesy Bulgaria, 1113 Sofia

Acad. G. Bonchev Str., Bl. 1 phone: +35 92-979 24 57 fax: +35 92-72 08 41

ker@bas.bg

kvassileva53@yahoo.com

Dipl.-Ing. Gerd Rosenthal
Senatsverwaltung für Stadtentwicklung
Abt. III – Geoinformation, Vermessung,
Wertermittlung
Hohenzollerndamm 177
10713 Berlin
E-mail: gerd.rosenthal@senstadt.verwalt-