
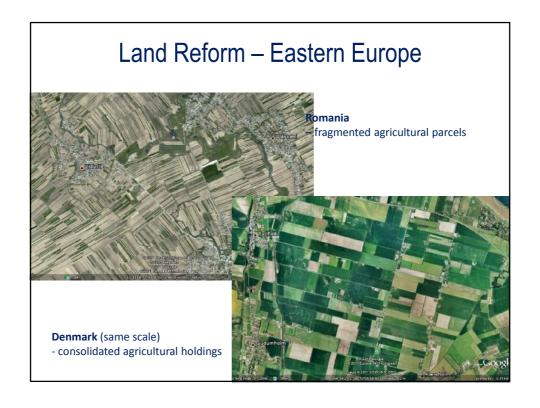
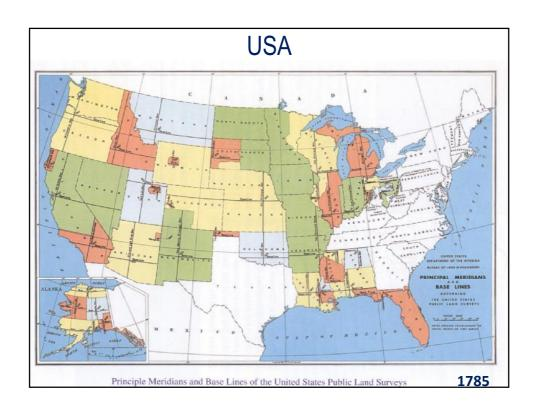



Benefits to Society		
Support for governance and the rule of law		Protection of state lands
Alleviation of poverty		Management of land disputes
Security of tenure		Improvement of land use planning
Support for formal land markets		Development of infrastructure
Security of credit	Land Administration for Sustainable Development	Management of resources and environment
Support for land and property taxation		Management of information and statistical data
Available online English, French, Spanish http://go.esri.com/landrecords-ebook		Williamson, Enemark, Wallace, Rajabifard, ESRI Press, 2010, 500 pages.









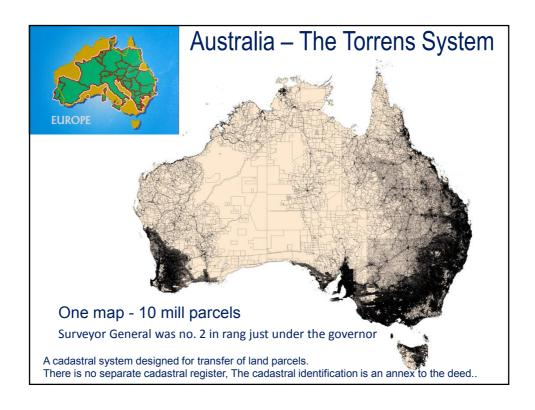
## U.S.A.

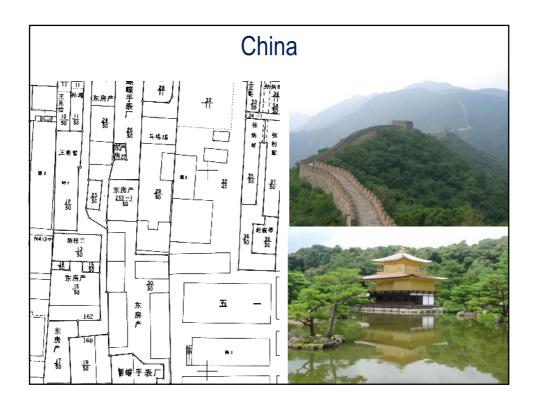
# Mount Rushmore, South Dakota

Three surveyors and some other guy




George Washington, Thomas Jefferson, Theodor Roosevelt, Abraham Lincoln













### The 2030 Agenda

17 Goals, 169 targets, and 230 indicators

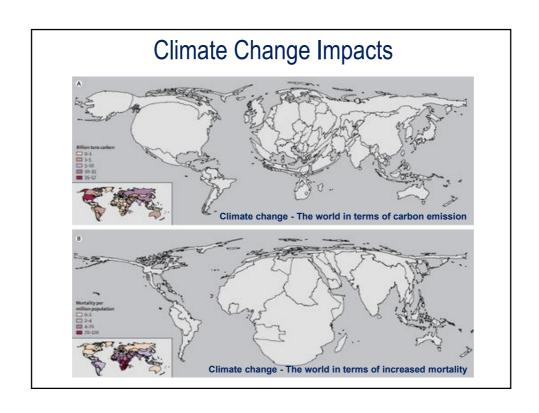


#### Goal 1: End poverty in all its forms everywhere

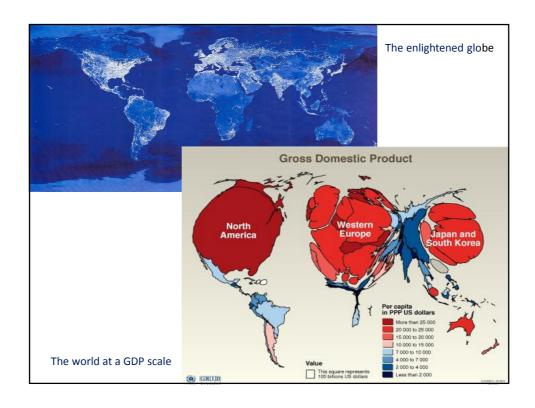
**Target 1.4.** By 2030, ensure that all men and women, in particular the poor and the vulnerable, have equal rights to ownership and control over land and other forms of property.

Indicator 1.4.2: Proportion of total adult population with secure tenure rights to land,










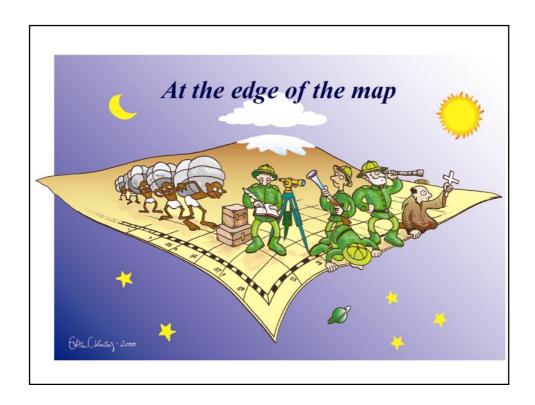




## New challenges / opportunities

- Contribute to achieving the Sustainable Development Goals
- Implementing a sustainable and "Fit-For-Purpose" model for securing land rights for all in developing countries
- Moving from 30% of the world's population having secure rights to land in 2015 to 80% in 2030
- Contribute to remedy the damage caused by climate change and rapid urban growth
- The surveyors' professionalism is challenged and in the centre
- The coming decades are the era of the surveyors...







# Good land governance is about building a sustainable future





Beautiful Bergen

