DEVELOPMENTS IN TURKISH CADASTRE AND OPEN DATA APPLICATIONS

Dr. Orhan ERCAN Mert Yasin ÖZ



TURKEY AT A GLANCE

A POPULATION OF 80 (+3) MLN 50% UNDER AGE 30

LOKOMOTIVE SECTOR OF TURKISH ECONOMY

TURKEY RANKED 2ND AFTER CHINA IN
INTERNATIONAL CONTRACTING BUSINESS. "42
TURKISH CONRACTORS" RANKED AMONG
WORLD'S TOP 250

SOURCE: ENR (ENGINEERING NEWS REORD 2017)

NEW INFRASTRUCTURE INVESTMENTS

- ISTANBUL 3RD AIRPORT.
- CANAL ISTANBUL
- ISTANBUL FINANCE CENTRE
- BRIDGES, TUNNELS, AIRPORTS, HIGH SPEED TRAINS, NATURAL GAS PIPELINES, LOGISTICS CENTRES, CITY HOSPITALS ETC.

WORKING AREAS

ENGINEERING SURVEYS
CADASTRE RENOVATION (COMPANIES)
POST CADASTRE ACTIVITIES (LICENSED OFFICES)
LAND CONSOLIDATION
PHOTOGRAMMETRIC MAPPING
GIS/DIGITIZATION
URBAN REGENERATION PROJECTS
LAND VALUATION
GEODETIC WORKS/GNSS
LAND DEVELOPMENT PLANS
EXPROPRIATION
MUNICIPAL WORKS
FTC...

PROPERTY RIGHTS AND PROTECTIONS

PROPERTY RIGHTS

 PROPERTY RIGHTS THAT ARE *LEGALLY PROTECTED*, SECURE, RECORDED IN A SINGLE, ACCURATE, ELECTRONIC REGISTRY AND THAT LEAD TO HIGH LEVELS OF FORMAL OWNERSHIP FOR ALL CITIZENS

LEGAL PROTECTION

- **EFFECTIVE AND SUFFICIENT LEGAL FRAMEWORK EXIST** TO PROTECT PROPERTY RIGHTS FOR ALL CITIZENS.
- EVERYONE HAS THE RIGHT TO OWN AND INHERIT PROPERTY. THESE RIGHTS MAY BE LIMITED BY LAW IN VIEW OF PUBLIC INTEREST.
- FOREIGN OWNERS HAVE EQUAL PROPERTY OWNERSHIP RIGHTS WITH SOME RESTRICTIONS DEFINED IN LAND REGISTRY LAW ARTICLE 34 AND 35.

CADASTRE

- LAND REGISTRY AND CADASTRE ACTIVITIES ARE MANAGED AND CARRIED OUT BY ONE INSTITUTION, ACCORDING TO THE CIVIL CODE OF TURKEY, LAND REGISTRY SYSTEM IS GUARANTEED BY STATE AUTHORITY.
- PEOPLE CAN ACCESS CADASTRAL FIGURE OF A PARCEL VIA INTERNET (<u>cbs.tkgm.gov.tr</u>). ONLY RELATED PEOPLE WITH PARCEL (OWNER OR ATTORNEY) CAN DEEPLY RESEARCH CADASTRE REGISTERS IN LOCAL CADASTRE OFFICES.
- GNSS SYSTEMS ARE EXTREMELY BEING USED FOR CADASTRE IN TURKEY

LAND REGISTRY

- NO NOTARY SYSTEM, REGISTRATION
 PROCESS DOES NOT INCLUDE ANY NOTARY IN
 TURKEY. CONTRACTS AND OTHER DOCUMENTS
 HAVE TO BE PREPARED IN LAND REGISTRY
 OFFICES BY AUTHORIZED OFFICERS.
- THE DURATION OF TIME IN CALENDAR DAYS THAT IT WOULD TAKE TO COMPLETE THE TRANSFER IS 1 OR 2 DAYS

TAKBIS

CADASTRE INFORMATION SYSTEM (TAKBIS)

"LRC - IS" IS ONE OF THE FUNDAMENTAL E-GOVERNMENT PROJECT OF TURKEY.
LRC-IS IS COVERING ALMOST 650 DIFFERENT TYPE OF OFFICIAL LAND REGISTRY TRANSACTIONS. IT IS FULLY OPERATIONAL SINCE 2004.



ADRESS INFORMATION
SYSTEM IS INTEGRATED
WITH THE CENTRAL CIVIL
REGISTRATION SYSTEM
(UNIQUE TR
IDENTIFICATION NUMBER)



VALUATION BASED REAL ESTATE INFORMATION SYSTEM IS INTEGRATED WITH TAKBIS

ECONOMIC IMPORTANCE OF CADASTRE

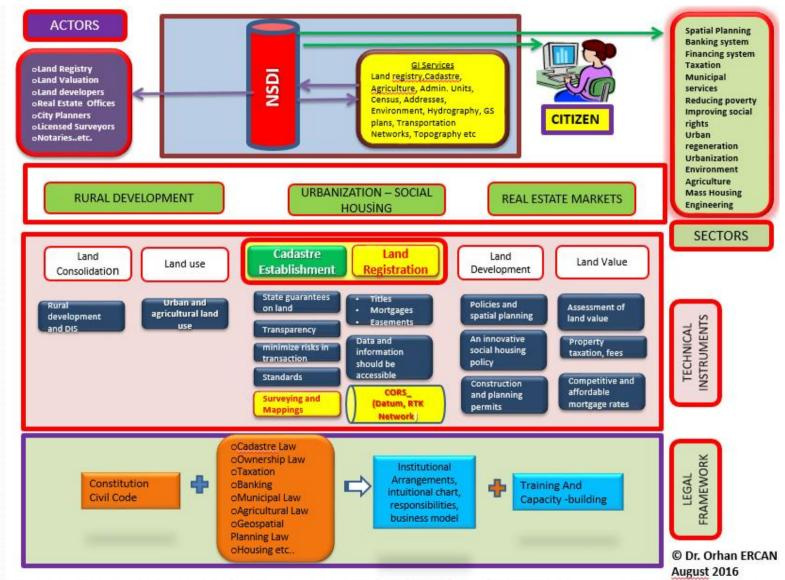
THERE ARE APPROXIMATELY 57
MILLION PARCELS AND OVER 2
MILLION TRANSACTIONS A
YEAR.

IN PARALLEL WITH THE
URBANISATION,
CONSTRUCTION SECTOR HAS
BEEN GROWING AND ALMOST
800,000 RESIDENTIAL
PROPERTIES GOT BUILDING
PERMITS ONLY IN 2017.

4,56 PERCENT OF GDP IS CONSTRUCTION SECTOR AND 9,8 PERCENT OF GDP IS REAL ESTATE ACTIVITIES IN 2014.

- CADASTRE INSTITUTION; REVOLVING FUND; USD 250 ML REVENUE PER YEAR
- STATE; FEES FROM LAND TRANSACTIONS IS MORE THAN USD 3,1 BN PER YEAR

IN TURKEY, OWING TO THE FACT THAT PROPERTIES ARE ONE OF THE MOST PREFERRED INVESTMENT INSTRUMENTS.



WHAT HAS CHANGED IN THE LAST 15 YEARS?

LR IS

CORS

CADASTRE COMPLETION
CADASTRE DIGITIZATION
LICENSED CADASTRE BUREAUS

CADASTRE RENOVATION

CADASTRE SW

OTTOMAN ARCHIEVE

INSTUTIONAL DEVELOPMENT

DATA SHARING

WORKING WITH PRIVATE COMPANIES

TKGM INTERNATIONAL

3D CADASTRE VALUATION

RESTRICTION FOR FOREIGNERS

ACQUIRING PROPERTY

2003

2018

UNDER DEVELOPMENT

NO 70% NO NO

LOCAL

NOT AVAILABLE FULLY ANALOGUE

NO NO

VERY LITTLE

NO NO

NO YES **FULLY OPERATIONAL**

YES - 2007 100% 2009 YES 100% YES

10,000,000 C parsel

YES 2014 DIGITAL 2012

YES YES YES

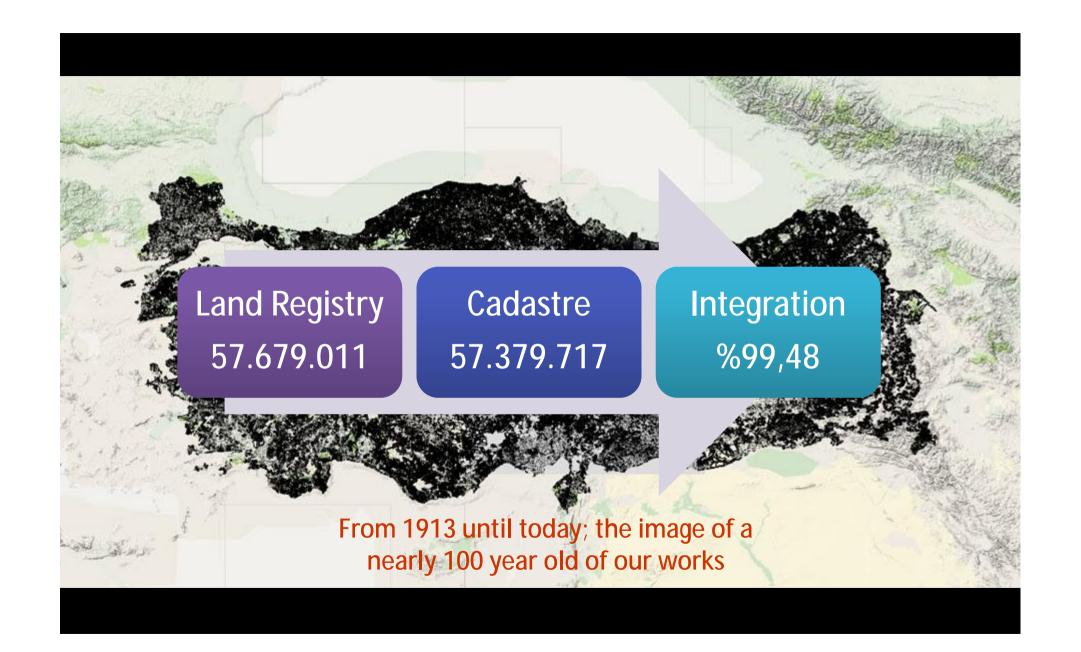
UNDER DISCUSSION PILOT PROJECT

PILOT PROJECT COMPLETED

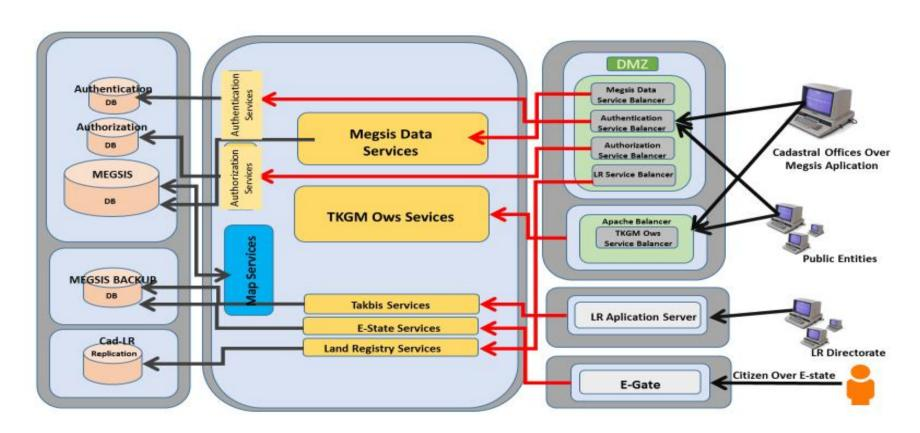
HAVE BEEN EASED

DEVELOPMENT OF GEOSPATIAL MATURITY PROCESS

- PARCEL INVENTORY APPLICATION (2009)
- SPATIAL PROPERTY SYSTEM (MEGSIS) (2010)
- CADASTRAL DATA SHARING WITH MAP SERVICES (2011)
- CADASTRAL DATA SHARING AT E-GOVERNMENT PORTAL (2012)
- PARCEL INQUIRY APPLICATION: WEB (2014)
- ORTOPHOTO SERVICES (2016)
- PARCEL INQUIRY APPLICATION: MOBILE (2016)
- LICENSED SURVEYING ENGINEERS AND BUREAUS SOFTWARE (LiHKAB) (2018)



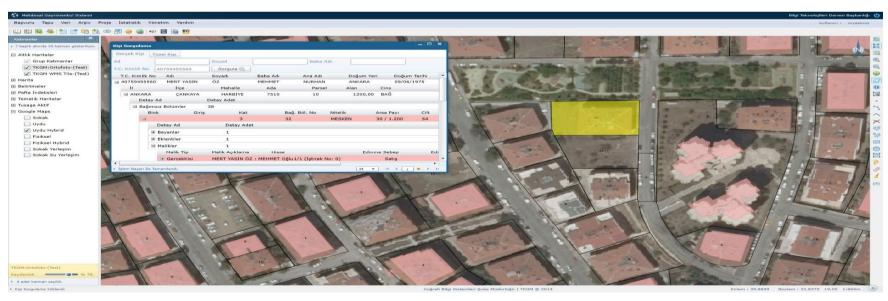
SPATIAL PROPERTY SYSTEM (MEGSIS)

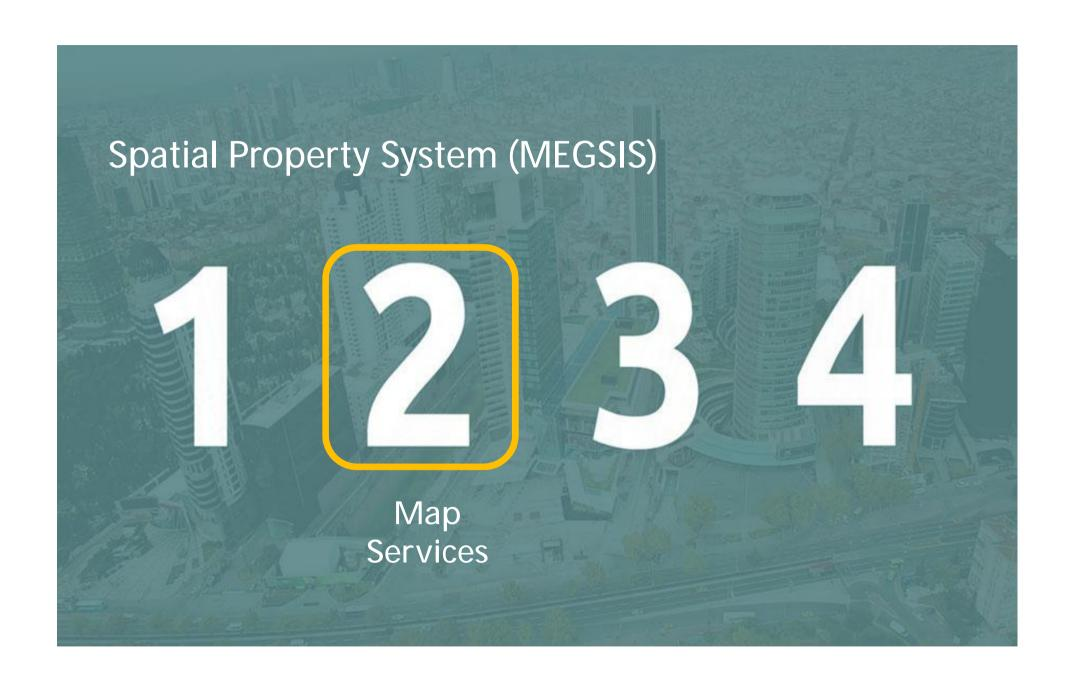




WEB APPLICATION

- CONTROLLING THE COMPATIBILITY OF LAND REGISTRY AND CADASTRAL DATA WITH EACH OTHER,
- COLLECTION OF ATTRIBUTE INFORMATION,
- VERIFICATION USING AIR IMAGES (ORTHOPHOTO AND GOOGLEMAPS),
- INCREASING THE QUALITY OF THE DATA WITH CONTROL INQUIRIES,
- THE DATA CAN BE KEPT UP TO DATE.





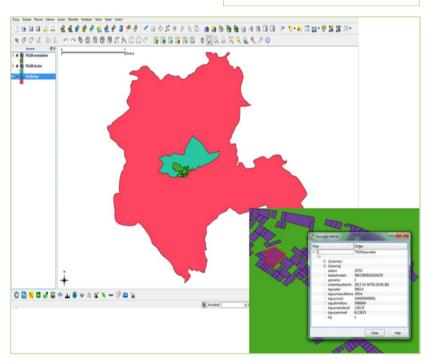
MAP SERVICES

- MAP SERVICES ARE DEVELOPED
 - IN ORDER TO SHARE CADASTRE DATA COLLECTED WITHIN THE SCOPE OF MEGSIS WITH INSTITUTIONS, ORGANIZATIONS AND MUNICIPALITIES THAT HAVE DEMANDED THEM ACCORDING APPROPRIATE PROTOCOLS.
- THE STANDARDS OF THE DATA ARE TESTED WITH OPEN SOURCE AND COMMERCIAL PRODUCTS.

MAP SERVICES



2018 TOTAL INQUIRY AMOUNTS VIA WEB SERVICES IN TURKEY		
MONTHS	WMS	WFS
January	100.929.192	9.306.910
February	86.684.046	8.167.796
March	53.975.560	12.479.842
April	50.786.816	16.453.716
May	62.165.763	12.147.124
June	43.408.687	13.803.928
TOTAL Monthly Average	397.950.064 66.325.011	72.359.316 12.059.886

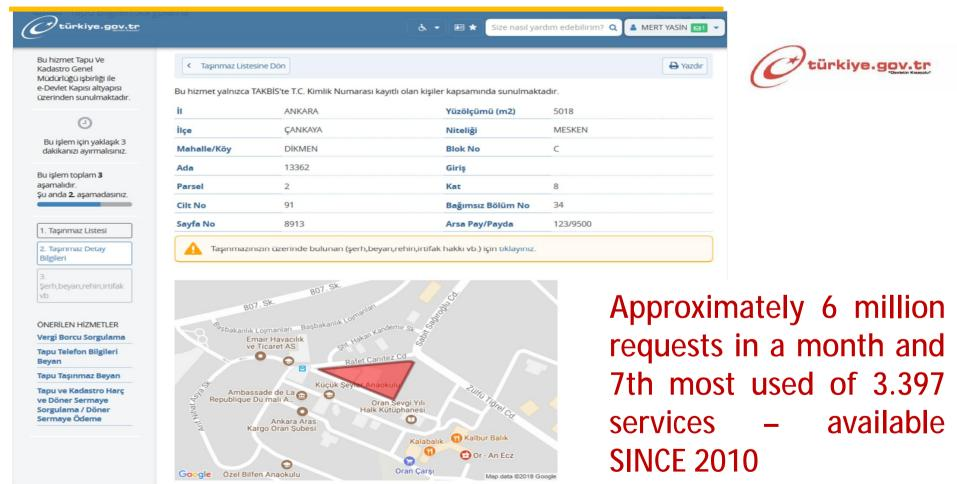


the average of the last 6 months inquiries has reached 66M WMS service demands per month and 12M WFS service demands per month.

Spatial Property System (MEGSIS) **E-Government** Services

E-GOVERNMENT SERVICES

THESE SERVICES ARE THE FIRST SPATIAL SERVICES OFFERED FROM WWW.TURKIYE.GOV.TR.







PARCEL INQUIRY INFORMATION OUTPUT on the left side WW DISTRUBUTION OF INQUIRIES on the right

Spatial Property System (MEGSIS) Ortophoto Services

ORTOPHOTO SERVICES



ORTHOPHOTO SERVICES PRESENT ORTHOPHOTO MAPS THAT HAVE BEEN PRODUCED AT 1/5.000 SCALE, BY USING THE OPEN SOURCE GDAL LIBRARY AT A TILE MAP SERVICE (TMS) STANDARD.



DATA SHARING





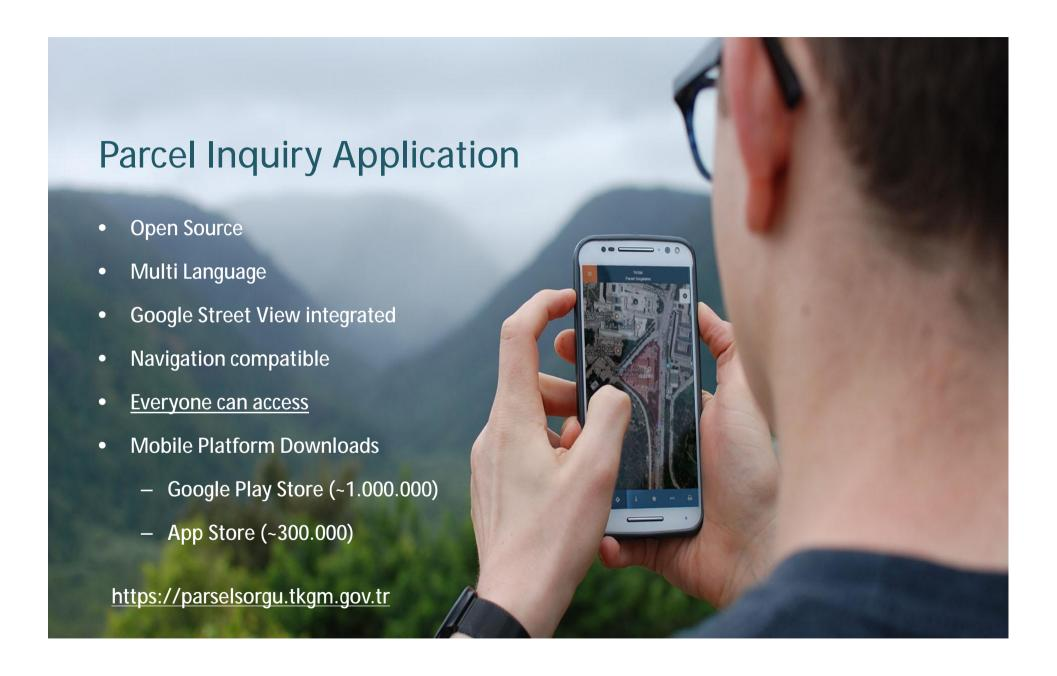
MINISTRY OF INTERIOR MINISTRY OF FINANCE

MASAK ECONOMIC CRIMES

DASKEARTHQUAKE INSURANCE

UNDERSECRETARI AT OF TREASURY MINISTRY OF JUSTICE PROPERTY DATA
LAND REGISTRY-CADASTRE

Data sharing with ~ 1.000 institution !!!



THANKS...

