LADM Implementation Prototype for 3D Cadastre Information System of Multi-Level Apartment in Indonesia

International FIG workshop on the Land Administration Domain Model (LADM2013)

24 – 25 September 2013 (in conjunction with ISG2013) Kuala Lumpur, Malaysia

Yanto Budisusanto Trias Aditya Rochmad Muryamto



IDEA



led to the

development of multi-level and vertical buildings Limitations of land supply for infrastructure developments in urban areas



International FIG workshop on the Land Administration Domain Model (LADM2013) www.isoladm.org



Figure : Apartemen "Thamrin Residence" Source : http://jakartacity.olx.co.id/



Figure	: Flats units (Strata Tittle) at
	Tanahabang, Jakarta Pusat
Source	: http://www.beritajakarta.com/

Massive developments and uses of high rise buildings and constructions such as muti-level apartments and overpass structures in big cities in Indonesia indicated that the demand for space above the ground surface is rapidly increasing in recent years.

International FIG workshop on the Land Administration Domain Model (LADM2013) www.isoladm.org

© ISO 2010 - All rights reserved

ISO TC 211/SC

Date: 2010-10-10

ISO/DIS 19152

ISO TC 211/SC /WG 7

Secretariat: SN

Land Administration Domain Model (LADM) is an international standard that provides basic classes including 2D Spatial Unit and 3D Spatial Unit as well as RRR which are applicable to facilitate 3D property objects registration and visualization for land and space registration (Lemmen et al., 2010)

Geographic information — Land Administration Domain Model (LADM)

Information géographique — Modèle du domaine de l'administration des terres (LADM)

Warning

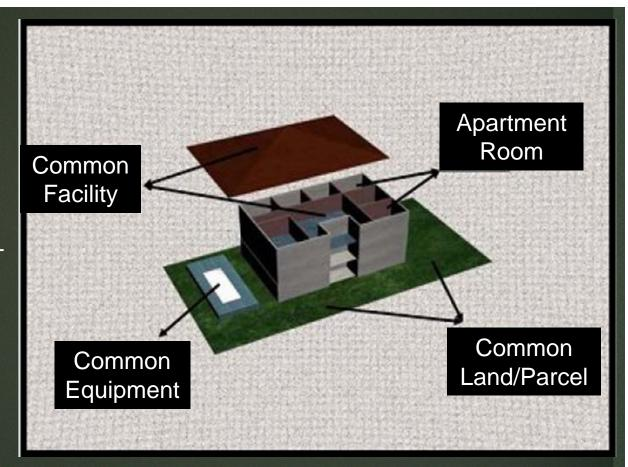
This document is not an ISO International Standard. It is distributed for review and comment. It is subject to change without notice and may not be referred to as an International Standard.

Recipients of this draft are invited to submit, with their comments, notification of any relevant patent rights of which they are aware and to provide supporting documentation.

International FIG workshop on the Land Administration Domain Model (LADM2013)

Basic classes of LADM components are used as conceptual references for enhancing good land governance principles in 3D cadastre system prevailing in Indonesia.

For this purposes, Law on Multilevel Appartments and Strata Title (Act No. 20/2011) and standard services on land registration systems (Land Office Executive Order No. 1/2010) are used as technical references.



Law on (multi-level) appartment regulates the opportunity to build, manage, and use of appartment buildings. It defines that an appartment building consists of : common objects, common room, common land/parcel and appartment room that can be owned by individuals or parties. It regulates the principles on the acquisition and registration of ownership rights of appartment rooms.

International FIG workshop on the Land Administration Domain Model (LADM2013)

GOAL

- This paper deals with the development of a prototype of 3D cadastre information system that is capable to facilitate the registration of multi-level property spaces using LADM principles and according to national law and services standards.
- The paper will explore the use of LADM basic units and use of Delphi, PostGIS to manage spatial data and attributes for supporting registration and visualization of multi-level appartment by implementing the principles depicted in the current law and executive order related to strata title registration of property objects.

International FIG workshop on the Land Administration Domain Model (LADM2013)

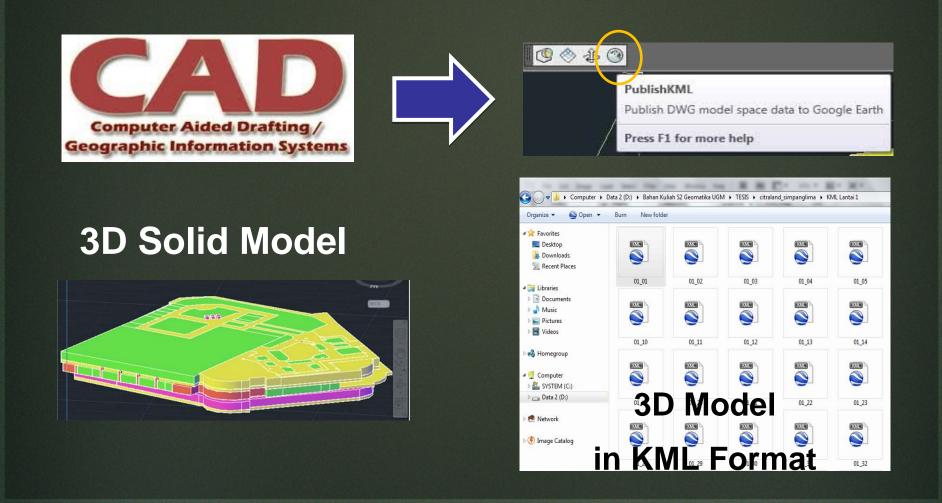
Case Study

The data used in this study consist of spatial data of 3D geometries of Simpanglima Plasa Building, Semarang, Middle Java in digital format.





International FIG workshop on the Land Administration Domain Model (LADM2013) www.isoladm.org



International FIG workshop on the Land Administration Domain Model (LADM2013) www.isoladm.org

 open source GIS binaries by Frank Waemerdam



📕 Edit Data - PostgreSQL 9.1 (localhost:5432) - coba - coba

File	Edit	View	Tools	Help			
🗄 🔲 🥮 🗖 💼 🖷 👕 🍞 💡 🖡 No limit 🛛 🔽							
		ogc_fid [PK] se		wkb_geometry geometry(MultiPolygonZ,32749)	name character varying	description character varying	
1		1		01060000A0ED7F00000C0000000103000	Solid [101F1]	<i< th=""></i<>	
*							
<							
Scratch pad							

International FIG workshop on the Land Administration Domain Model (LADM2013)

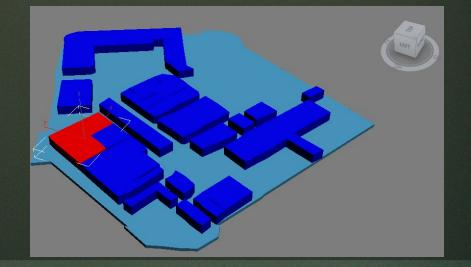


3D Solid Model



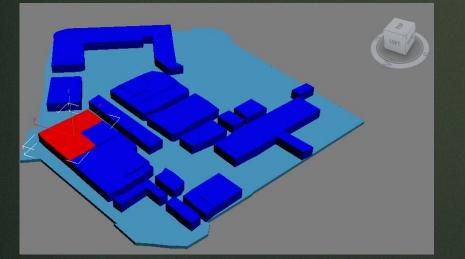
*.3ds file format will be stored in PostgreSQL+PostGIS

3ds max will export to \rightarrow *.3ds



International FIG workshop on the Land Administration Domain Model (LADM2013) www.isoladm.org

3D Model in *.3ds format Visualization by GLScene



OpenGL (Open Graphic Library) based 3D library for delphi

OpenGL Solution for Delphi Home :: Features :: FAQ :: Help :: Gallery GLSViewer - 01 27.3DS File View Actions Options ? 1102 tris --- FPS D:\DWGto3DS\Ruang_Lantai_1\01_27.3DS

International FIG workshop on the Land Administration Domain Model (LADM2013)

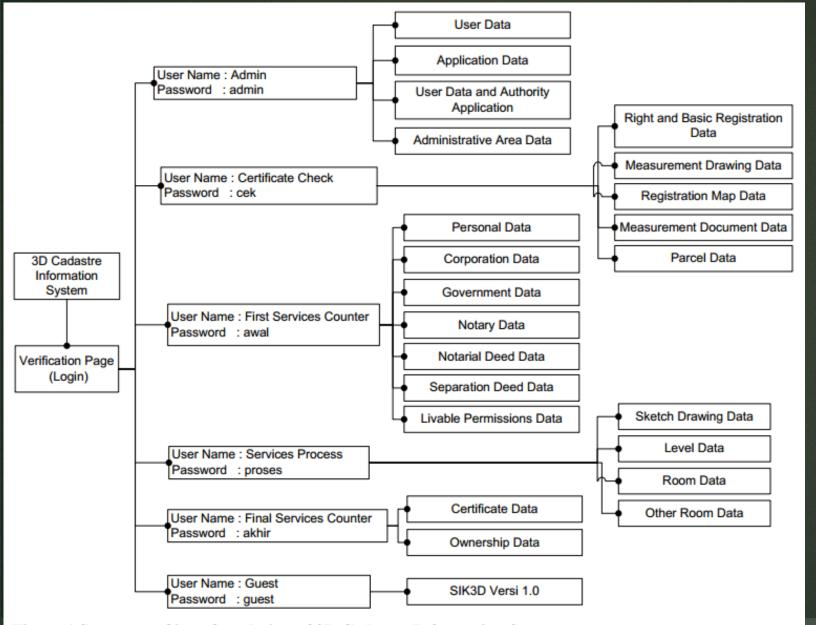
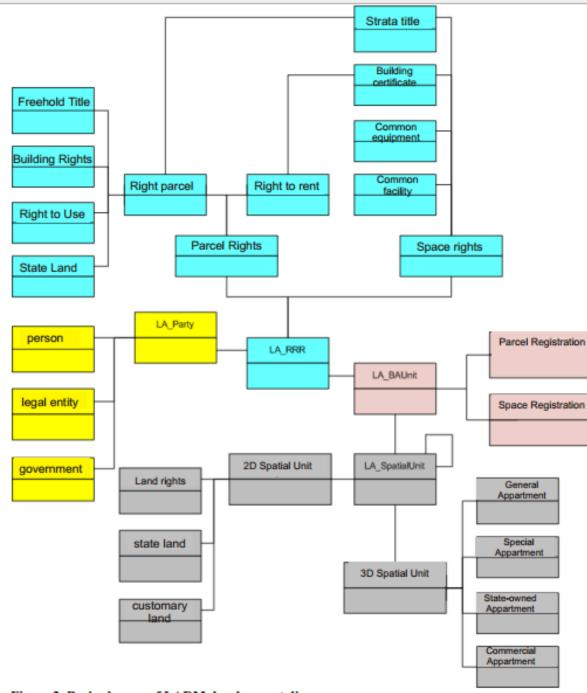


Figure 1.Structure of interface design of 3D Cadastre Information System

International FIG workshop on the Land Administration Domain Model (LADM2013) www.isoladm.org



Data Models

The basic classes of LADM development model to the Law No 20/2011 on Appartment

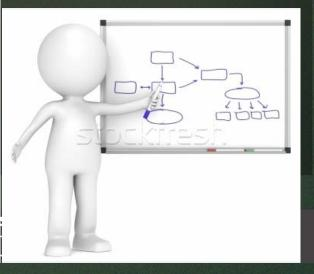
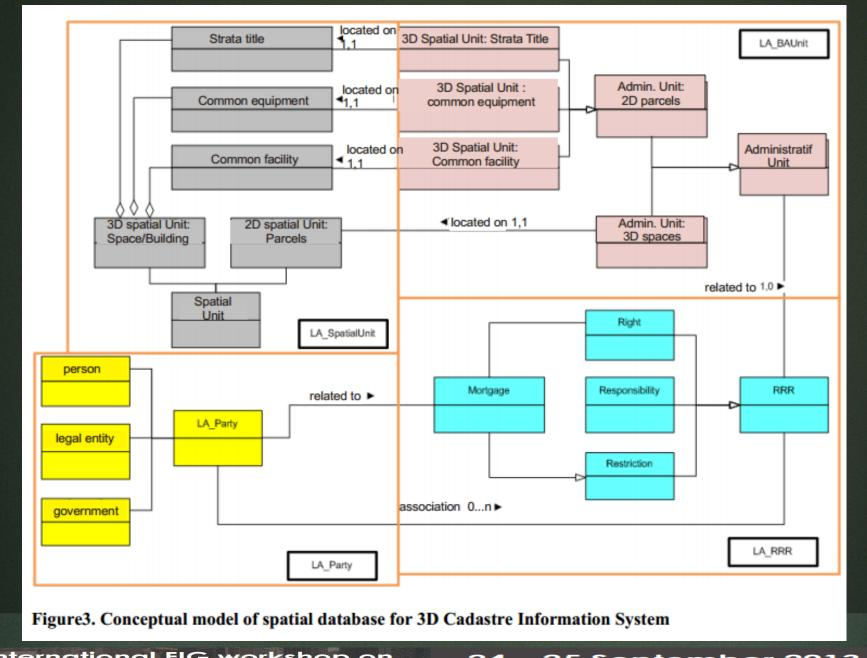
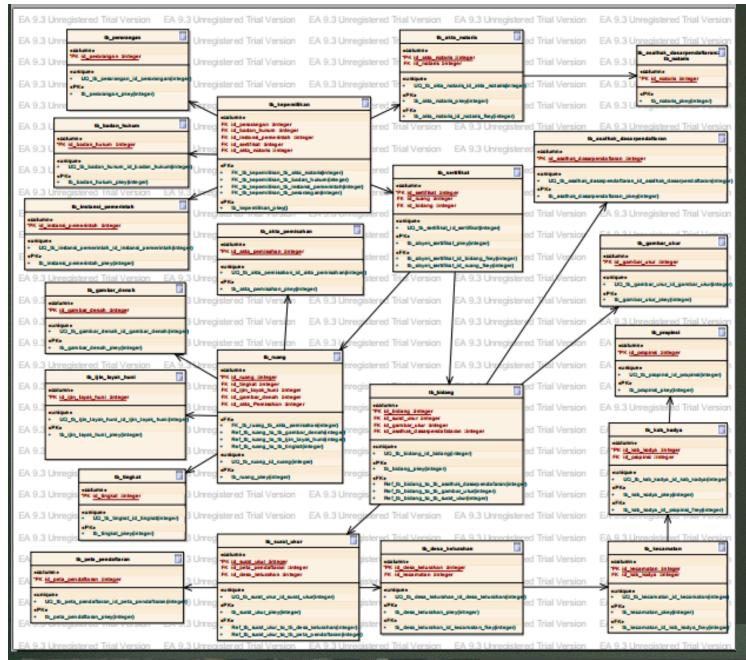


Figure 2. Basic classess of LADM development diagram



International FIG workshop on the Land Administration Domain Model (LADM2013) www.isoladm.org



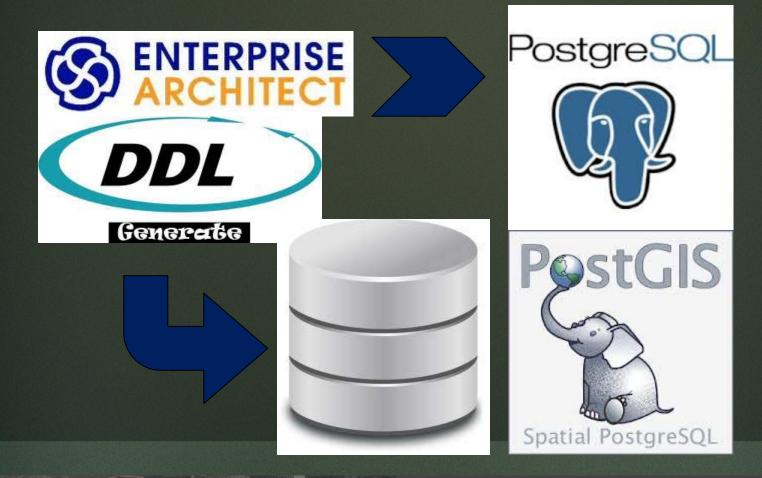
Logical Model

Logical Model was used to generate the DDL (Data Definition Language)

DDL was used to process the Physical Database System

International FIG workshop on the Land Administration Domain Model (LADM2013)

Execute the DDL to Physical Model in Database System



International FIG workshop on the Land Administration Domain Model (LADM2013)

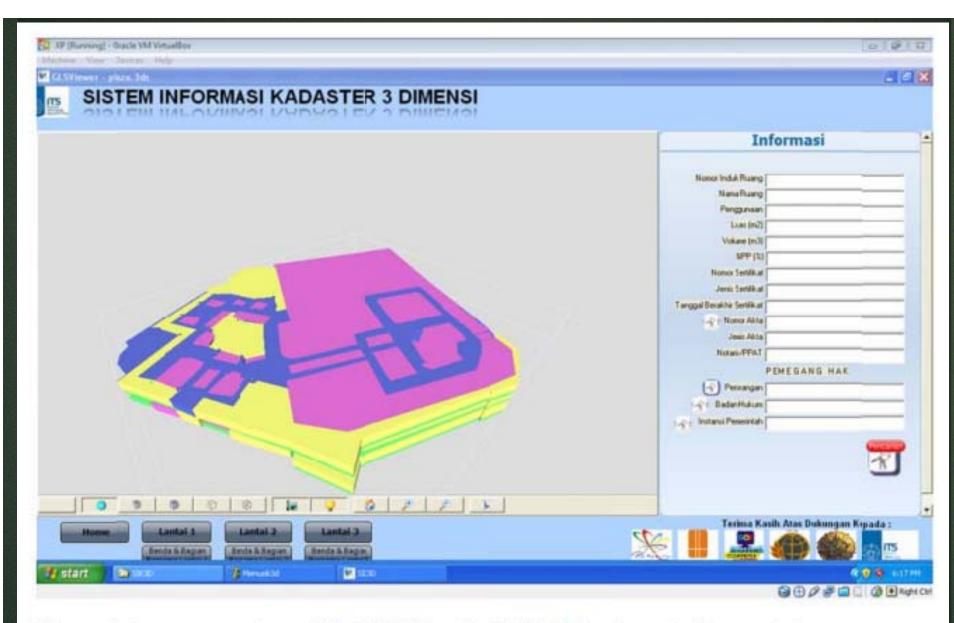


Figure 4. A screen capture of the SIK3D as the LADM implementation prototype

International FIG workshop on the Land Administration Domain Model (LADM2013) www.isoladm.org

CONCLUSION

The basic classes of LADM (Land Administration Domain Model) can be accommodated for a rights registration system of the space (3D cadastre) applicable in accordance to the Law. No. 20/2011 on Appartment and Executive Order of Chief of National Land Office No. 01/2010 on service standards on land registration.

•LA_Party class comprises of Individual person, Legal Entity and Government Agencies as a right holder.

•LA_RRR class is implemented as a type of space rights referring to the deed and related documents specifying the status of the rights of ownership.

•LA_BAUnit class refers to the procedures and rights registration system.

•LA_SpatialUnit class refers to a 3-dimensional object (apartment/ flats units)

International FIG workshop on the Land Administration Domain Model (LADM2013) www.isoladm.org

CONCLUSION

This study successfuly implement a prototype of a desktop-based 3D cadastral information system by using the Delphi Programming utilising PostGIS spatial databases that are created based on adoption of LADM basic classes





The prototype, called SIK3D, has met the terms of service standards for strata title registration processing and visualization as well as to effectively link between the subjects and the property objects

International FIG workshop on the Land Administration Domain Model (LADM2013) www.isoladm.org

REFERENCES

 Anonim (2010) Head of National land Office's Executive Order Number 1/2010 on Services Standards on Land Registration. Badan Pertanahan Nasional Republik Indonesia (BPN-RI).
 Anonim (2011) Law Number 20/2011 on Appartment .

- Aditya, T., Iswanto, F., Wirawan, A. & Laksono, D. P. (2011) 3D Cadastre Web: Prospects and Developments. In: Fendel, E., Oosterom P. van, Ploeger, H., Stoter, J., Streilein, A. & Tijssen, T. (Eds.) 2nd International Workshop on 3D Cadastres. Delft, FIG & TU Delft.
 Lemmen, C., Oosterom, P. van, Thompson, R., Hespanha, J. P.& Uitermark, H. (2010) The modelling of Spatial Units (parcels) in the Land
- Administration Domain Model (LADM). XXIV International FIG Congress. Sydney, FIG.
- Sucaya, I. K. G. A. (2009) Application and Validation the Land Administration Domain Model in a Real Life Situation (A Case Study in Indonesia). Geo-Information Management and Land Administration. Enschede, ITC.

International FIG workshop on the Land Administration Domain Model (LADM2013) www.isoladm.org



International FIG workshop on the Land Administration Domain Model (LADM2013) www.isoladm.org