

Honduras Land Administration Program

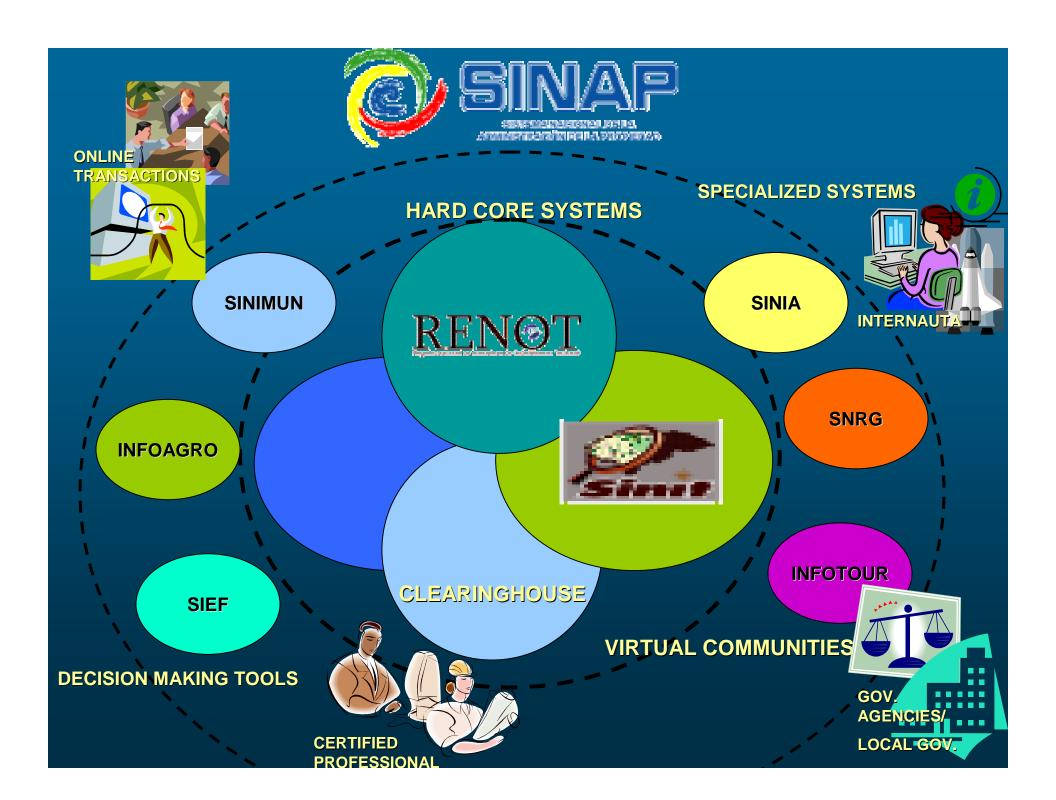
PATH

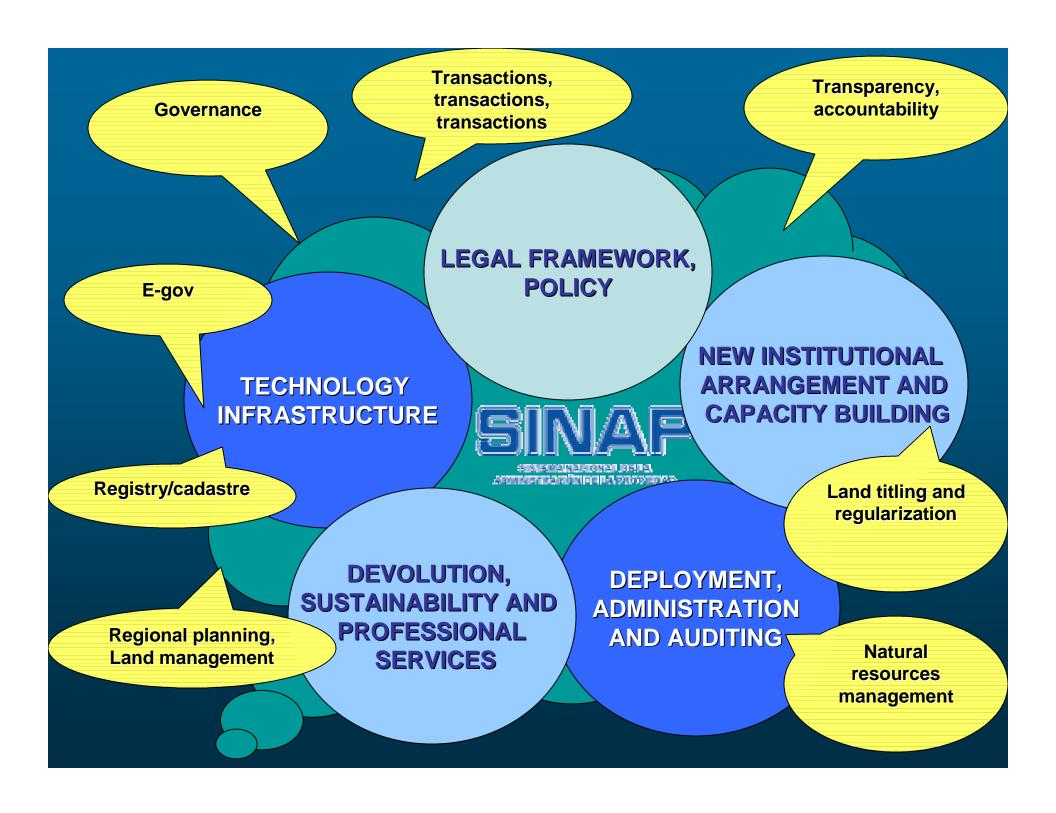




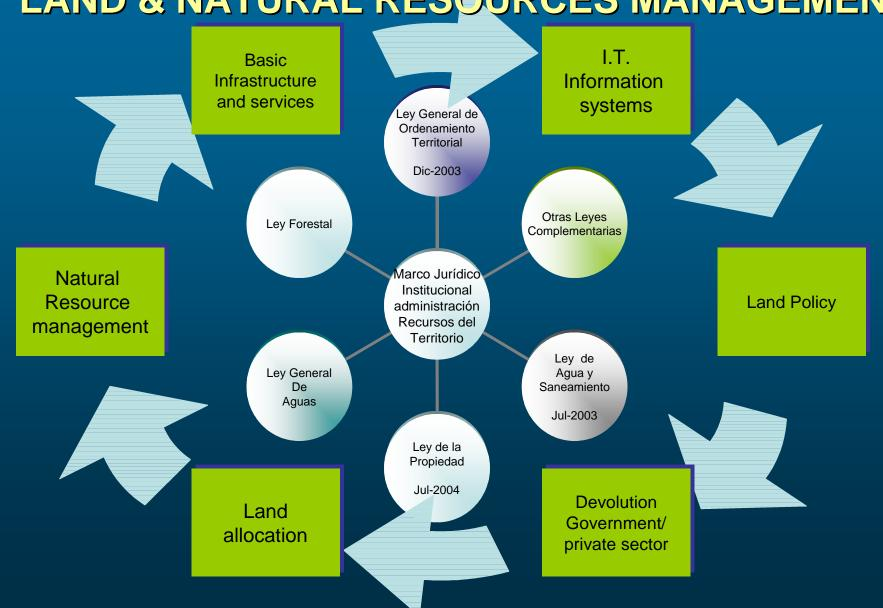
PROPERTY ADMINISTRATION NATIONAL SYSTEM

- Create a new national infrastructure for geospatial data, capable of promoting an effective and cost efficient management of the State's, private sector's, and civil society's resources.
- Electronic transaction environment, where geospatial data from different agencies converges. Agencies interconnected by computer science communications, in such a way that the richness of its information is linked and published for quick access and users convenience.





REVISED LEGAL FRAMEWORK RELATED TO LAND & NATURAL RESOURCES MANAGEMENT



NEW PROPERTY LAW

- Property Institute
- Electronic and remote transactions, digital signature, online/ real-time
- Standard formats
- Registry officials in the private sector,
 Certified professionals
- Land tenure regularization mechanisms
- Credit & investment incentives



UNIFIED REGISTRY SYSTEM

- Migrate from a deed registry to a transaction registry, parcel based, of both public and private real state property. Linked to land use restrictions
- Migrate from maps to decision making tools
- Registry-cadastre systemic relationship
- Eliminate registry offices geographical boundary restrictions
- Land tenure regularization as a change agent for the registry
- Better transactions and land markets: access to information, time and cost reduction and legal security
- Combined with other registries: movable assets, intellectual property, trade registry, land value and



NATIONAL TERRITORY INFORMATION SYSTEM

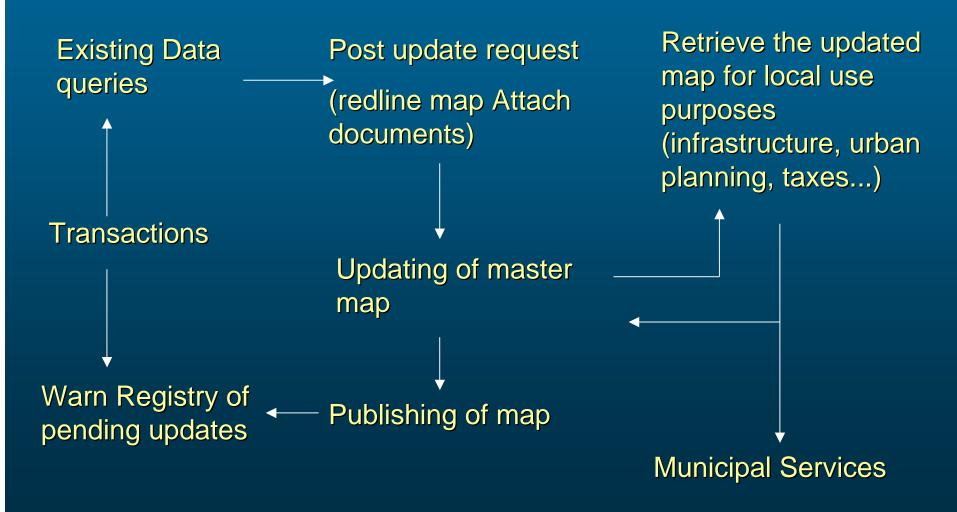
LAND MANAGEMENT & LAND USE NORMS REGISTRY

- Small and large scale map management
- Regional planning instrument, land policy
- Virtual communities, central government agencies, local government, private sector, academics, professionals
- Land use norms management, Zoning enforcement, It's a registry, linked to land registry



SINIMUN

MUNICIPAL INFORMATION SYSTEM (data maintenance)




CERTIFIED PROFESSIONALS









Standard forms
Online transaction









SURVEYORS

Cadastre works

Land regularization



THANK YOU...

