Issues Related to Land Administration

Christiaan Lemmen Yaoundé, Cameroon October 23rd 2013























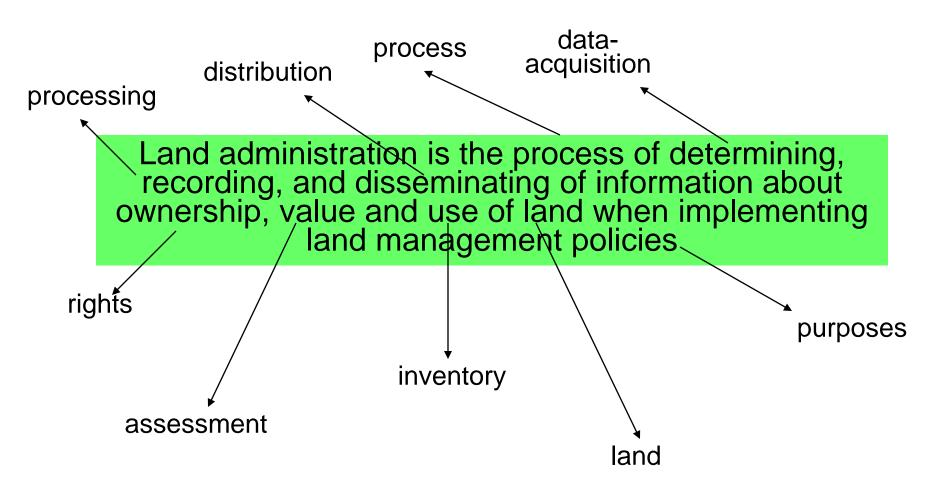




Human activities and land related

 To manage this we need a complete overview of existing situation

Land Administration



Source: UN/ECE Land Administration Guidelines 1996

Determining










Determining






Determining: fixed boundaries



Monumentation



Recording



Disseminating







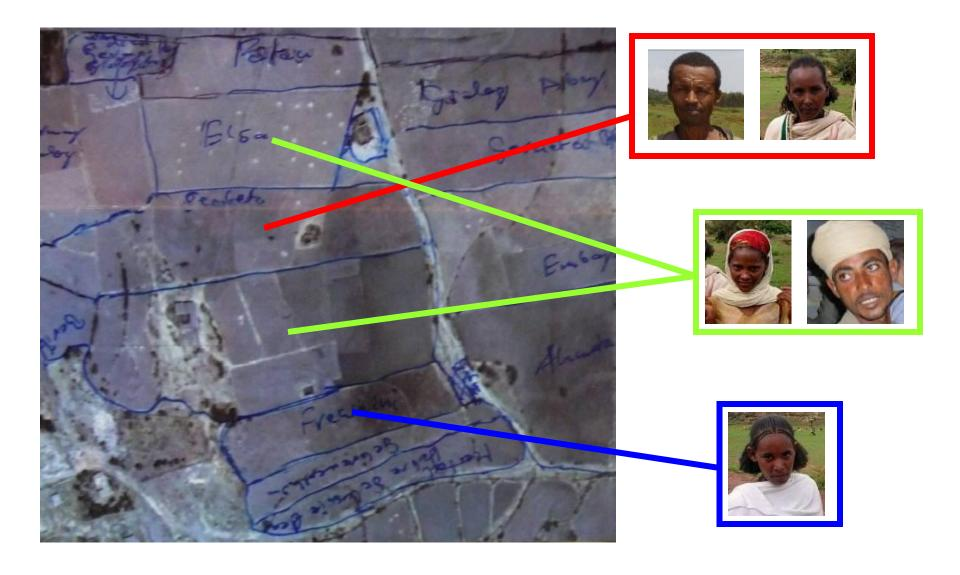


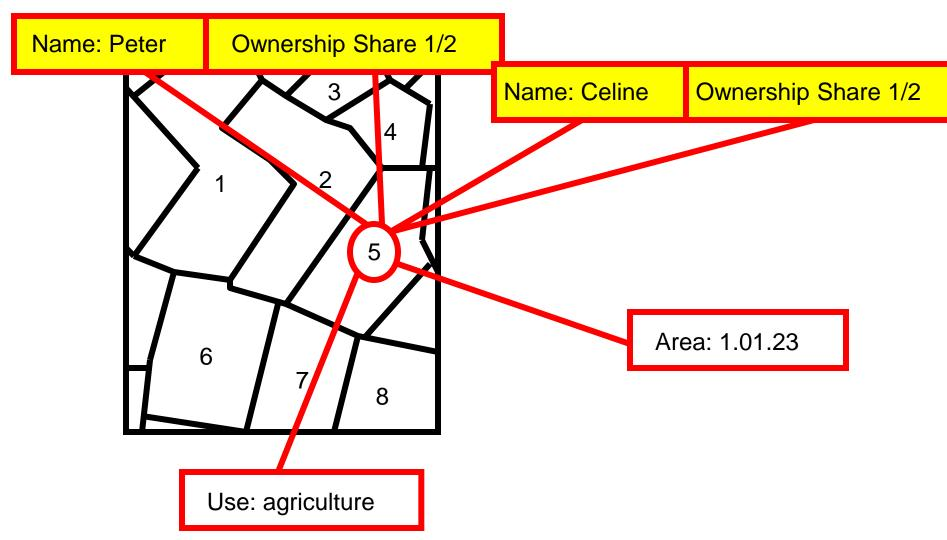






People – land relations




















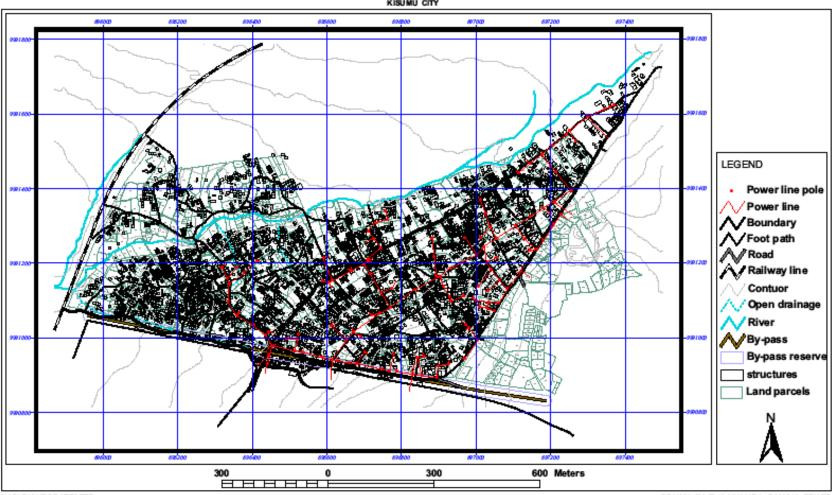




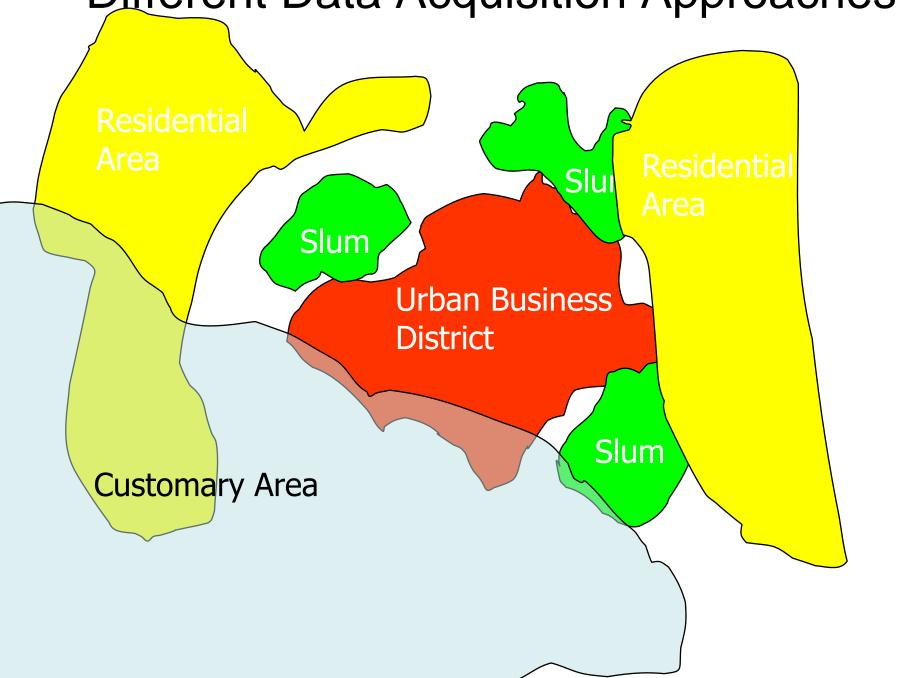




OBUNGA INFORMAL SETTLEMENT KISUMU CITY



Different Data Acquisition Approaches





Worldwide: $\pm 6.000.000.000$ relations between people and land

Worldwide:

 $\pm 4.500.000.000$ relations between people and land undocumented

This has to be done as quick as possible

This has to be done as quick as possible

- Implementation of land policy
- Land reform
- Certainty of ownership
- Social justice
- Women's access to land
- Legal certainty
- Land market
- Public services/taxation

- Reduction of dispute
- Access to credit
- Development and use of land
- Resource management
- Environmental protection
- Improved conveyancing
- Food security
- Housing

Customary Areas





Slums





State Lands



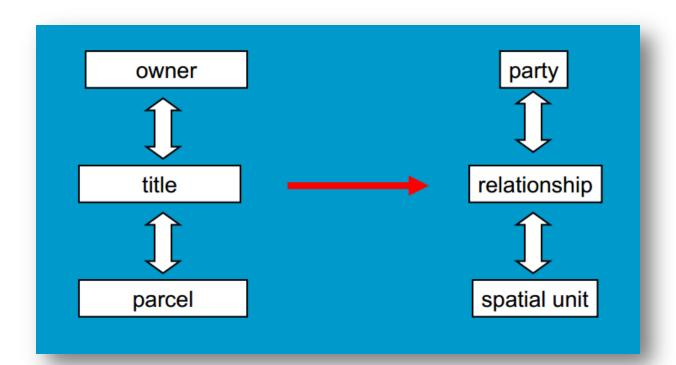
Private Land



All land rights

- Ownership
- Apartment Right
- Co-operations
- Occupation
- Tenancy
- Possession
- Miri Milk Waqf
- Restriction Types
- State Property
- Etc << can be extended

- Non-formal and informal rights
- Customary Types,
- Indigenous Rights
- Tenancy
- Possession
- (Certificate of) Comfort
- Disagreement
- Overlap
- Uncontrolled Privatisation
- Conflict situations



- All people to land relations
- Systematic identification of all spatial units
- Global boundary identification on imagery
- Organisation for maintenance
- Improvements during maintenance (sporadic)




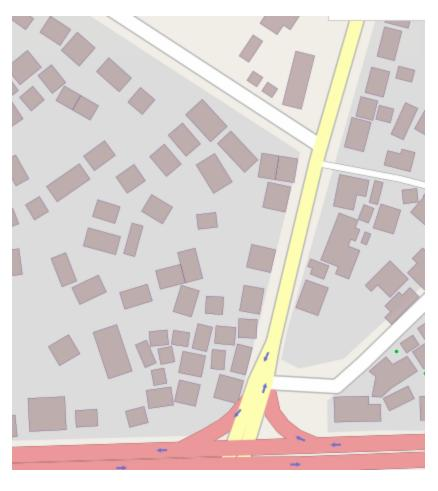






Open Data Sources










Google




Point Cadastre





The Social Tenure Domain Model A Pro-Poor Land Tool

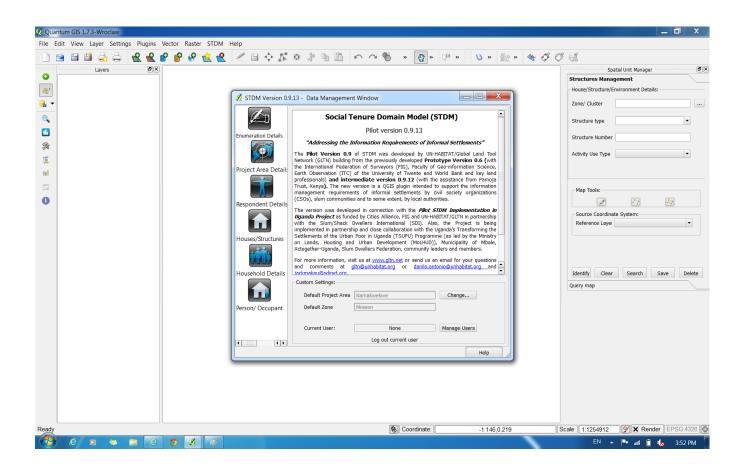








A software package











REPUBLIC OF NAMERIA

MINDS OF LANDS AND RESETTLEMENT

Combine No. OSHICLE CORRECTS

feet t

PRETERVATE OF REGISTRATION OF RECEIGNMENTS OF ENCESTING CUSTOMARY LAND EXCEPT As in the Command Land Bullion Ant of Section 38, Regulation St.

OF BUILDING CREEKING THAT

Crop Field and Residential Unit

observation of encountry hand right which has here recognised, as described an tise basis

is sequented

Okeande A Communal Area in Omulando District

(proportion of land to which conservely land eight has been allowed):

MANUFACTURE.

6.2 hectares

Has been insegment to be light by

Ms Lovis Kamati

that names of pursue to whose the tight ownered has been allocated.

Okasondy A

prevalential address of pursus to wheat right has been allowated:

Signature of Chatagorism Receipts of the Beard.

Ehrei



the figure of the foreign the contract of opening to Look Planted. Street Street Store Per litropa Francis Inschile office a Continuous section of

The country is all under soften. Protonia (Issue) Divisions Constitution Control of September 1 Name and Address of the Owner, where Fig. carried that below improved by Section Section Codes

Personal contract on one of Chief.

Legend

· Dates states

C3 Perellinantes

Thanks



